# EAST BONITA BEACH ROAD

COMMUNITY DEVELOPMENT
DISTRICT

December 14, 2020
BOARD OF SUPERVISORS
SPECIAL MEETING
AGENDA

#### East Bonita Beach Road Community Development District OFFICE OF THE DISTRICT MANAGER

2300 Glades Road, Suite 410W 

Boca Raton, Florida 33431

Phone: (561) 571-0010 

Toll-free: (877) 276-0889 

Fax: (561) 571-0013

December 7, 2020

Board of Supervisors East Bonita Beach Road Community Development District

Dear Board Members:

#### **ATTENDEES:**

Please identify yourself each time you speak to facilitate accurate transcription of meeting minutes.

**NOTE: Meeting Time** 

The Board of Supervisors of the East Bonita Beach Road Community Development District will hold a Special Meeting on December 14, 2020, at 11:00 a.m., at the offices of D.R. Horton, 10541 Ben C. Pratt Six Mile Cypress Parkway, Fort Myers, Florida 33966. The agenda is as follows:

- 1. Call to Order/Roll Call
- 2. Public Comments
- 3. Administration of Oath of Office to Newly Elected Supervisors, Michael Bone [SEAT 1], J. Wayne Everett [SEAT 2] and Tim Martin [SEAT 4] (the following to be provided in a separate package)
  - A. Guide to Sunshine Amendment and Code of Ethics for Public Officers and Employees
  - B. Membership, Obligations and Responsibilities
  - C. Financial Disclosure Forms
    - I. Form 1: Statement of Financial Interests
    - II. Form 1X: Amendment to Form 1, Statement of Financial Interests
    - III. Form 1F: Final Statement of Financial Interests
  - D. Form 8B Memorandum of Voting Conflict
- 4. Consideration of Resolution 2021-02, Canvassing and Certifying the Results of the Landowners' Election of Supervisors Held Pursuant to Section 190.006(2), Florida Statutes; and Providing for an Effective Date
- 5. Consideration of Resolution 2021-03, Designating a Chair, a Vice Chair, a Secretary, Assistant Secretaries, a Treasurer and an Assistant Treasurer of the East Bonita Beach Road Community Development District, and Providing for an Effective Date

Board of Supervisors East Bonita Beach Road CDD December 14, 2020, Regular Meeting Agenda Page 2

- 6. Approval of Phase Two Plat
- 7. Acceptance of Unaudited Financial Statements as of October 31, 2020
- 8. Approval of Minutes
  - A. November 6, 2020 Public Hearings and Special Public Meeting
  - B. November 9, 2020 Landowners' Meeting
- 9. Other Business
- 10. Staff Reports
  - A. District Counsel: Hopping, Green & Sams, PA
  - B. District Engineer: Banks Engineering, Inc.
  - C. District Manager: Wrathell, Hunt and Associates, LLC
    - NEXT MEETING DATE: May 17, 2021 at 10:30 A.M.
      - QUORUM CHECK

MICHAEL BONE	IN PERSON	PHONE	No
J. WAYNE EVERETT	In Person	PHONE	□No
LANDON THOMAS	In Person	PHONE	□No
TIM MARTIN	In Person	PHONE	□No
ASHLEY KOZA	In Person	PHONE	□No

- 11. Audience Comments/Supervisors' Requests
- 12. Adjournment

Should you have any questions, please do not hesitate to contact me directly at 239-464-7114.

Sincerely,

Chesley "Chuck" Adams

District Manager

FOR BOARD MEMBERS AND STAFF TO ATTEND BY TELEPHONE:

CALL IN NUMBER: 1-888-354-0094 CONFERENCE ID: 8593810

#### **RESOLUTION 2021-02**

A RESOLUTION OF THE BOARD OF SUPERVISORS OF THE EAST BONITA BEACH ROAD COMMUNITY DEVELOPMENT DISTRICT CANVASSING AND CERTIFYING THE RESULTS OF THE LANDOWNERS' ELECTION OF SUPERVISORS HELD PURSUANT TO SECTION 190.006(2), FLORIDA STATUTES, AND PROVIDING FOR AN EFFECTIVE DATE

**WHEREAS,** the East Bonita Beach Road Community Development District ("District") is a local unit of special-purpose government created by, and existing pursuant to Chapter 190, *Florida Statutes*, being situated entirely within Lee County, Florida; and

WHEREAS, pursuant to Section 190.006(2), Florida Statutes, a landowners' meeting is required to be held within 90 days of the District's creation and every two years following the creation of the District for the purpose of electing supervisors of the District; and

WHEREAS, such landowners' meeting was held on November 9, 2020, and the below recited persons were duly elected by virtue of the votes cast in his/her favor; and

**WHEREAS,** the Board of Supervisors of the District, by means of this Resolution, desire to canvass the votes and declare and certify the results of said election.

#### NOW THEREFORE, BE IT RESOLVED BY THE BOARD OF SUPERVISORS OF THE EAST BONITA BEACH ROAD COMMUNITY DEVELOPMENT DISTRICT:

Section 1.	The following persons	are found,	certified, a	and declared	to have been	duly
elected as S	Supervisor of and for the	District, ha	ving been e	elected by the	e votes cast in	their
favor as sh	own:					

iavoi as silowii.			
	Seat 1	Votes	
	Seat 2	Votes	
	Seat 4	Votes	
Section 2. In accordance with Section in number of votes cast for the Supervisor been elected for the following term of control of the following term of controls.	, the above-named	•	
	4-Year Term		
	4-Year Term		
	2-Year Term		

 $\underline{\textbf{Section 3.}} \ \, \textbf{This resolution shall become effective immediately upon its adoption}.$ 

#### PASSED AND ADOPTED THIS 14<sup>th</sup> DAY OF DECEMBER, 2020.

Attest:	EAST BONITA BEACH ROAD COMMUNITY DEVELOPMENT DISTRICT		
Secretary/Assistant Secretary	Chair/Vice Chair, Board of Supervisors		

#### **RESOLUTION 2021-03**

A RESOLUTION DESIGNATING A CHAIR, A VICE CHAIR, A SECRETARY, ASSISTANT SECRETARIES, A TREASURER AND AN ASSISTANT TREASURER OF THE EAST BONITA BEACH ROAD COMMUNITY DEVELOPMENT DISTRICT, AND PROVIDING FOR AN EFFECTIVE DATE.

WHEREAS, the East Bonita Beach Road Community Development District ("District") is a local unit of special-purpose government created by, and existing pursuant to Chapter 190, Florida Statutes, being situated in Lee County, Florida; and

**WHEREAS**, the Board of Supervisors of the District desires to appoint the below-recited persons to the offices specified.

NOW, THEREFORE, BE IT RESOLVED BY THE BOARD OF SUPERVISORS OF THE EAST BONITA BEACH ROAD COMMUNITY DEVELOPMENT DISTRICT:

**DISTRICT OFFICERS.** The District officers are as follows:

1.

is appointed Chair
is appointed Vice Chair
is appointed Secretary
is appointed Assistant Secretary
is appointed Assistant Secretary
is appointed Assistant Secretary
is appointed Assistant Secretary
is appointed Treasurer
is appointed Assistant Treasurer

2. **EFFECTIVE DATE**. This Resolution shall become effective immediately upon its adoption.

#### Adopted this 14<sup>th</sup> day of December, 2020.

ATTEST:	EAST BONITA BEACH ROAD COMMUNITY DEVELOPMENT DISTRICT		
Secretary/Assistant Secretary			



### THIS INSTRUMENT WAS PREPARED BY ENGINEERING PROFESSIONAL ENGINEERS, PLANNERS, & LAND SURVEYORS

SERVING THE STATE OF FLORIDA

10511 SIX MILE CYPRESS PARKWAY - SUITE 101 FORT MYERS, FLORIDA 33966 PHONE: 239-939-5490 FAX: 239-939-2523

FLORIDA BUSINESS CERTIFICATE NUMBER LB 6690

SEASONS AT BONITA PHASE TWO

AND 2, TOWNSHIP 48 SOUTH, RANGE 26 EAST A SUBDIVISION LYING IN SECTIONS 1

CITY OF BONITA SPRINGS, LEE COUNTY, FLORIDA, BEING A REPLAT OF TRACT "B-3", TRACT "FD", TRACT "D-4", TRACT "L-8", AND TRACT "L-9", SEASONS AT BONITA, RECORDED IN INSTRUMENT NUMBER 2018000200311, PUBLIC RECORDS OF LEE COUNTY, FLORIDA

#### INSTRUMENT NUMBER

SHEET 1 OF 9

#### NOTICE:

LANDS DESCRIBED IN THIS PLAT MAY BE SUBDIVIDED BY THE DEVELOPER WITHOUT THE ROADS, DRAINAGE, WATER AND SEWER FACILITIES BEING ACCEPTED FOR MAINTENANCE BY THE CITY OF BONITA SPRINGS. ANY PURCHASER OF A LOT IN THIS SUBDIVISION IS ADVISED TO DETERMINE WHETHER THE LOT MAY BE SUBJECT TO ASSESSMENT OR CALLED UPON TO BEAR A PORTION OR ALL OF THE EXPENSE OF CONSTRUCTION, MAINTENANCE OR IMPROVEMENT OF ROADS, DRAINAGE, WATER AND SEWER FACILITIES.

#### NOTICE:

LANDS DESCRIBED IN THIS PLAT ARE SUBJECT TO A COMMUNITY DEVELOPMENT DISTRICT ESTABLISHED AND OPERATING PURSUANT TO FLORIDA STATUTES 190.001 ET SEQ. ANY PURCHASER OF A LOT IN THE SUBDIVISION ESTABLISHED BY THIS PLAT IS ADVISED THAT A COMMUNITY DEVELOPMENT DISTRICT MAY ENACT RULES, REGULATIONS AND ASSESSMENTS SEPARATE FROM THE CITY OF BONITA SPRINGS.

#### LEGAL DESCRIPTION:

ALL OF TRACTS "B-3", TRACT "FD", TRACT "D-4", TRACT "L-8", AND TRACT "L-9", SEASONS AT BONITA, ACCORDING TO THE MAP OF PLAT THEREOF, RECORDED IN INSTRUMENT NUMBER 2018000200311, PUBLIC RECORDS OF LEE COUNTY, FLORIDA.

#### SURVEYOR'S CERTIFICATION:

I HEREBY CERTIFY THAT THIS PLAT OF SEASONS AT BONITA PHASE TWO, A SUBDIVISION LYING IN SECTIONS 1 AND 2, TOWNSHIP 48 SOUTH, RANGE 26 EAST, CITY OF BONITA SPRINGS, LEE COUNTY, FLORIDA, BEING A REPLAT OF TRACT "B-3", TRACT "FD", TRACT "D-4", TRACT "L-8", AND TRACT "L-9", SEASONS AT BONITA, ACCORDING TO THE MAP OF PLAT THEREOF, RECORDED IN INSTRUMENT NUMBER 2018000200311, OF THE PUBLIC RECORDS OF LEE COUNTY, FLORIDA WAS PREPARED UNDER MY DIRECTION AND SUPERVISION AND COMPLIES WITH ALL OF THE SURVEY REQUIREMENTS OF CHAPTER 177, PART I, FLORIDA STATUTES.

I FURTHER CERTIFY THAT THE PERMANENT REFERENCE MONUMENTS (P.R.M.'S) HAVE BEEN PLACED AT THE LOCATIONS SHOWN ON THE PLAT.

ALLEN M. VOSE III. P.S.M. PROFESSIONAL SURVEYOR AND MAPPER FLORIDA CERTIFICATION NO. 7191 BUSINESS CERTIFICATION NO. 6690

BANKS ENGINEERING 10511 SIX MILE CYPRESS PARKWAY - SUITE 101 FORT MYERS, FLORIDA 33966

#### NOTES:

1. SUBJECT PROPERTY CONTAINS: 65.63 ACRES, MORE OR LESS.

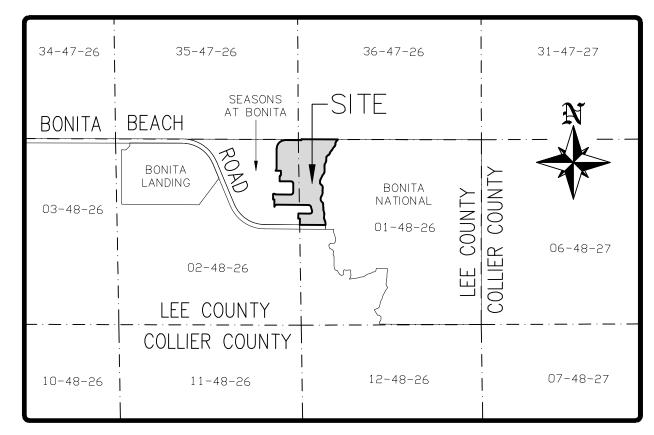
2. ALL DIMENSIONS ARE IN FEET AND DECIMAL PARTS THEREOF.

3. BEARINGS AND DISTANCES ARE BASED ON THE "STATE PLANE COORDINATE SYSTEM" FLORIDA ZONE WEST NAD 83/2011 (CORS), WHEREIN THE NORTH LINE OF THE NORTHWEST QUARTER OF SECTION 1, TOWNSHIP 48 SOUTH RANGE 26 EAST BEARS N 89°15'00" E. THE STATION IS THE ANTENNA REFERENCE POINT OF THE GPS ANTENNA BASED AT PAGE FIELD. THE STATION IS A GPS CONTINUOUSLY OPERATING REFERENCE STATION DESIGNATION - FORT MYERS CORS ARP. HORIZONTAL VALUES WERE ESTABLISHED AND ADJUSTED BY THE NATIONAL GEODETIC SURVEY IN AUGUST 2011. THE HORIZONTAL VALUES WERE ESTABLISHED BY GPS OBSERVATIONS. THE LOCAL SCALE FACTOR IS 0.999954040.

LAT OF SEASONS AT BONITA PHASE TWO, A SUBDIVISION LYING IN SECTIONS 1 AND 2, TOWNSHIP 48 SOUTH, RANGE 26 EAST, CITY OF BONITA SPRINGS, LEE COUNTY, FLORIDA, BEING A REPLAT OF TRACT "B-3", TRACT "FD", TRACT "D-4", TRACT "L-8", AND TRACT "L-9", SEASONS AT BONITA, ACCORDING TO THE MAP OF PLAT THEREOF, RECORDED IN INSTRUMENT NUMBER 2018000200311, OF THE PUBLIC RECORDS OF LEE COUNTY, FLORIDA, WAS FILED FOR RECORD AT \_\_\_\_\_ DAY OF \_\_\_, 2020, AND DULY RECORDED AS INSTRUMENT \_\_\_\_\_ IN THE PUBLIC RECORDS

LINDA DOGGETT CLERK OF CIRCUIT COURT IN AND FOR LEE COUNTY, FLORIDA

OF LEE COUNTY, FLORIDA.



VICINITY SKETCH (NOT TO SCALE)

COMMUNITY DEVELOPMENT DISTRICT

BOARD OF SUPERVISORS

### NOTICE:

THIS PLAT, AS RECORDED IN ITS GRAPHIC FORM, IS THE OFFICIAL DEPICTION OF THE SUBDIVIDED LANDS DESCRIBED HEREIN AND WILL IN NO CIRCUMSTANCES BE SUPPLANTED IN AUTHORITY BY ANY OTHER GRAPHIC OR DIGITAL FORM OF THE PLAT. THERE MAY BE ADDITIONAL RESTRICTIONS THAT ARE NOT RECORDED ON THIS PLAT THAT MAY BE FOUND IN THE PUBLIC RECORDS OF LEE COUNTY, FLORIDA.

#### **DEDICATION:**

KNOW ALL MEN BY THESE PRESENTS THAT FORESTAR (USA) REAL ESTATE GROUP INC., A DELAWARE CORPORATION, THE OWNER OF THE HEREIN DESCRIBED LAND, HAS CAUSED THIS PLAT OF SEASONS AT BONITA PHASE TWO, A SUBDIVISION LYING IN SECTIONS 1 AND 2, TOWNSHIP 48 SOUTH, RANGE 26 EAST, CITY OF BONITA SPRINGS, LEE COUNTY, FLORIDA, BEING A REPLAT OF TRACT "B-3", TRACT "FD". TRACT "D-4", TRACT "L-8", AND TRACT "L-9", SEASONS AT BONITA, ACCORDING TO THE MAP OF PLAT THEREOF, RECORDED IN INSTRUMENT NUMBER 201800020031 OF THE PUBLIC RECORDS OF LEE COUNTY, FLORIDA TO BE MADE AND DOES HEREBY

- A. TO SEASONS AT BONITA COMMUNITY ASSOCIATION, INC., ITS SUCCESSORS AND ASSIGNS, WITH THE RESPONSIBILITY FOR MAINTENANCE
- 1. ALL OF TRACTS "A-2" THROUGH TRACT "A-4" AS PRIVATE ROAD RIGHT-OF-WAYS (R/W), SUBJECT TO A PUBLIC UTILITY EASEMENT (P.U.E.) DEDICATED BELOW. AND EASEMENTS DEPICTED HEREON.
- 2. ALL OF TRACTS "B-4" AND "B-5" AS COMMON AREAS, SUBJECT TO EASEMENTS DEPICTED HEREON.
- 3. ALL PUBLIC UTILITY EASEMENTS (P.U.E.) FOR PUBLIC UTILITIES.
- B. DEDICATE TO EAST BONITA BEACH ROAD COMMUNITY DEVELOPMENT DISTRICT, ITS SUCCESSORS AND ASSIGNS, WITH THE RESPONSIBILITY FOR MAINTENANCE:
- 1. ACCESS EASEMENT OVER TRACT "FD-2" FOR THE PURPOSE OF ACCESS TO TRACTS "L-8" AND "L-9" ONLY AS NECESSARY FOR MAINTENANCE.
- 2. ALL DRAINAGE EASEMENTS (D.E.) FOR STORM WATER MANAGEMENT, DRAINAGE AND MAINTENANCE.
- 3. ALL IRRIGATION EASEMENTS (I.E.) FOR IRRIGATION SYSTEM OPERATION AND
- 4. ALL OF TRACTS "L-8" AND TRACT "L-9" FOR LAKES, STORM WATER
- MANAGEMENT, DRAINAGE, AND MAINTENANCE.
- 5. ALL LAKE MAINTENANCE EASEMENTS (L.M.E.) FOR STORM WATER MANAGEMENT, DRAINAGE AND MAINTENANCE.
- 6. THE PERPETUAL USE AND RIGHT OF INGRESS AND EGRESS OVER ALL ROADWAYS (TRACTS "A-2" THROUGH "A-4") FOR THE PURPOSE OF STORM WATER MANAGEMENT AREA, IRRIGATION, MAINTENANCE, AND SUBJECT TO A PUBLIC UTILITY EASEMENT (P.U.E.) AS DEDICATED BELOW.
- 7. ALL OF TRACT "D-4" AS COMMON AREA, SUBJECT TO THE EASEMENTS DEPICTED HEREON.
- C. TO ALL LICENSED OR FRANCHISED PUBLIC OR PRIVATE UTILITIES, A NON-EXCLUSIVE PUBLIC UTILITY EASEMENT (P.U.E.), AS SHOWN ON THIS PLAT FOR PUBLIC UTILITY PURPOSES, INCLUDING CONSTRUCTION, INSTALLATION, MAINTENANCE, AND OPERATION OF THEIR RESPECTIVE FACILITIES, INCLUDING CABLE TELEVISION SERVICES; PROVIDED, HOWEVER, NO SUCH CONSTRUCTION, INSTALLATION, MAINTENANCE AND OPERATION OF CABLE TELEVISION SERVICES SHALL INTERFERE WITH THE FACILITIES AND SERVICES OF AN ELECTRIC, TELEPHONE, GAS OR OTHER PUBLIC UTILITY. IN THE EVENT A CABLE TELEVISION COMPANY DAMAGES THE FACILITIES OF A PUBLIC UTILITY, IT SHALL BE SOLELY RESPONSIBLE FOR THE DAMAGES.

IN WITNESS WHEREOF, FORESTAR (USA) REAL ESTATE GROUP, INC., A DELAWARE CORPORATION, HAS CAUSED THIS DEDICATION TO BE MADE THIS \_\_\_\_ DAY OF \_\_\_\_\_\_ , 2020.

FORESTAR	(USA)	REAL	ESTATE	GROUP,	INC.
A DELAWAR	RÈ CÓF	RPORA	TION		

BY:	
MICHAEL QUINLEY PRESIDENT — EAST REGION	WITNESS
	PRINTED NAME
	WITNESS

PRINTED NAME

### SEASONS AT BONITA COMMUNITY ASSOCIATION, INC.:

SEASONS AT BONITA COMMUNITY ASSOCIATION, INC., A NOT-FOR-PROFIT FLORIDA CORPORATION, HEREBY ACCEPTS THE DEDICATION AND ACKNOWLEDGES RESPONSIBILITY FOR MAINTENANCE OF THE INFRASTRUCTURE ASSOCIATED WITH THE DEDICATION.

	RY.	WITNESS
R RD OF SUPERVISORS	BY:	PRINTED NAME
	AS:	WITNESS
		PRINTED NAME
OR AFFIRMED) AND SUBSCRIBED ENT OR ( ) ONLINE NOTARIZATION, 20, BY, E EAST BONITA BEACH ROAD	ACKNOWLEDGMENT:  STATE OF COUNTY OF	
F OF SAID DISTRICT WHO ( ) IS UCED AS	THE FOREGOING INSTRUMENT WAS SWORN TO BEFORE ME BY MEANS OF ( ) PHYSICAL PRE ON THIS DAY OF, 2 AS OF T	ESENT OR ( ) ONLINE NOTARIZATION, 2020, BY, THE SEASONS AT BONITA COMMUNITY
(IF USING STAMP, PERMANENT INK IS REQUIRED)	ASSOCIATION, INC., ON BEHALF OF SAID ASS KNOWN TO ME OR ( ) HAS PRODUCED	
	NOTARY PUBLIC - STATE OF	(IF USING STAMP, PERMANENT INK IS REQUIRED)
NOTARY SEAL	PRINTED NAME	
HE CITY COUNCIL	COMMISSION NO. MY COMMISSION EXPIRES  ACKNOWLEDGMENT:	NOTARY SEAL
	STATE OF COUNTY OF	
FILIPEK LERK HALF OF THE CITY	THE FOREGOING INSTRUMENT WAS SWORN TO BEFORE ME BY MEANS OF ( ) PHYSICAL PRE ON THIS DAY OF, 2 PRESIDENT EAST REGION OF FORESTAR (USA DELAWARE CORPORATION, WHO ( ) IS PERSO PRODUCED AS IDENTIFIC	ESENT OR ( ) ONLINE NOTARIZATION, 2020, BY MICHAEL QUINLEY, AS 3) REAL ESTATE GROUP, INC., A DNALLY KNOWN TO ME OR ( ) HAS
LAT CONFORMS - I.	NOTARY PUBLIC - STATE OF	(IF USING STAMP, PERMANENT INK IS REQUIRED)

NOTARY SEAL

PRINTED NAME

COMMISSION NO. MY COMMISSION EXPIRES

.ERk	('S	CER <sup>-</sup>	TIFIC	CATION	<b>l</b> :
REBY	CERTIF	Y THA	Г ТНЕ	ATTACHED	PΙ

CARLY JEANNE SANSEVERINO CITY ATTORNEY REVIEW BY THE DESIGNATED CITY PSM ON BEHALF OF THE CITY OF BONITA SPRINGS DETERMINED THAT THIS PLAT CONFORMS TO THE REQUIREMENTS OF F.S. CH. 177, PART I.

THIS PLAT IS ACCEPTED AND APPROVED BY THE CITY COUNCIL

DEBBIE FILIPEK

CITY CLERK

OF BONITA SPRINGS, LEE COUNTY, FLORIDA THIS \_\_\_\_\_ DAY

EAST BONITA BEACH ROAD

NAME:

SECRETARY

COUNTY OF \_\_\_\_\_

IDENTIFICATION.

PRINTED NAME

**APPROVALS:** 

PETER SIMMONS

MAYOR

OF \_\_\_\_\_, 2020.

ACKNOWLEDGMENT:

NOTARY PUBLIC - STATE OF \_\_\_\_\_

COMMISSION NO. MY COMMISSION EXPIRES

COMMUNITY DEVELOPMENT DISTRICT:

ON THIS \_\_ DAY OF \_\_\_\_\_, 2020, BY \_\_

THE EAST BONITA BEACH ROAD COMMUNITY DEVELOPMENT DISTRICT HEREBY

MAINTENANCE OF THE INFRASTRUCTURE ASSOCIATED WITH THE DEDICATION.

CHAIR

THE FOREGOING INSTRUMENT WAS SWORN TO (OR AFFIRMED) AND SUBSCRIBED

AS \_\_\_\_\_ OF THE EAST BONITA BEACH ROAD

COMMUNITY DEVELOPMENT DISTRICT. ON BEHALF OF SAID DISTRICT WHO ( ) IS

PERSONALLY KNOWN TO ME OR ( ) HAS PRODUCED \_\_\_\_\_ AS

BEFORE ME BY MEANS OF ( ) PHYSICAL PRESENT OR ( ) ONLINE NOTARIZATION,

ACCEPTS THE DEDICATION AND ACKNOWLEDGES RESPONSIBILITY FOR

JAY L. SWEET, LS# 5747 PROFESSIONAL SURVEYOR AND MAPPER

THIS INSTRUMENT WAS PREPARED BY

**ENGINEERING** 

PROFESSIONAL ENGINEERS, PLANNERS, & LAND SURVEYORS SERVING THE STATE OF FLORIDA 10511 SIX MILE CYPRESS PARKWAY - SUITE 101 FORT MYERS, FLORIDA 33966 PHONE: 239-939-5490 FAX: 239-939-2523



#### NOTES

1. ALL DIMENSIONS ARE IN FEET AND DECIMAL PARTS THEREOF.

2. ALL INTERNAL MONUMENTATION TO BE SET IN ACCORDANCE WITH F.S. SECTION 177,091.

3. ALL LOT LINES SHOWN ARE RADIAL UNLESS OTHERWISE NOTED.

#### FINISH FLOOR ELEVATIONS

THE SUBJECT PROPERTY AS SHOWN HEREON IS NOT LOCATED IN A SPECIAL FLOOD HAZARD AREA ON THE NATIONAL FLOOD INSURANCE PROGRAM'S FLOOD INSURANCE RATE MAPS. PER FLOOD INSURANCE RATE MAP NUMBER 12071C0685F, EFFECTIVE DATE AUGUST 28, 2008 (PANEL NOT PRINTED), THE SUBJECT PROPERTY LIES IN ZONE X HAVING NO BASE FLOOD ELEVATION.

THE SOUTH FLORIDA WATER MANAGEMENT DISTRICT (SFWMD) ENVIRONMENTAL RESOURCE PERMIT NO. 36-04234-P. ISSUED ON NOVEMBER 6, 2017, REQUIRES FINISH FLOOR ELEVATIONS BE ABOVE ELEVATION 18.22 FEET (NORTH AMERICAN VERTICAL DATUM OF 1988). IN ACCORDANCE WITH THE CITY OF BONITA SPRINGS REQUIREMENTS. THE FINISH FLOOR ELEVATIONS MUST BE PLACED ABOVE SFWMD MINIMUM FLOOR ELEVATION AND A MINIMUM OF 18 INCHES ABOVE THE CROWN OF THE ROAD, MEASURED AT THE CENTER OF THE LOT.

#### TRACT USE TABLE

TRACTS "A-2" THRU "A-4" PRIVATE ROAD RIGHT-OF-WAY,

DESIGNATED USE

INGRESS/EGRESS, PUBLIC UTILITY, IRRIGATION, DRAINAGE AND WATER DETENTION MAINTENANCE COMMON AREAS, IRRIGATION, DRAINAGE. AND LANDSCAPING

TRACT "D-4"

TRACTS "B-4" AND "B-5"

COMMON AREAS, IRRIGATION, DRAINAGE, LANDSCAPING AND PRIVACY WALL FUTURE DEVELOPMENT AND ACCESS FOR LAKE MAINTENANCE

LAKE, WATER DETENTION, DRAINAGE AND TRACT "L-8" AND "L-9" IRRIGATION

#### LEGEND

TRACT "FD-2"

- INDICATES PAGE - INDICATES IRON ROD INDICATES CENTERLINE - INDICATES NON-RADIAL - INDICATES RADIUS POINT - INDICATES NOT TO SCALE - INDICATES RIGHT-OF-WAY 76 INDICATES LOT NUMBER 76 - INDICATES UTILITY EASEMENT U.E. LB INDICATES LICENSED BUSINESS P.T. INDICATES POINT OF TANGENCY - INDICATES ROADWAY EASEMENT D.E. - INDICATES DRAINAGE EASEMENT INDICATES INSTRUMENT NUMBER - INDICATES IRRIGATION EASEMENT - INDICATES CONCRETE MONUMENT INDICATES POINT OF CURVATURE ID.# - INDICATES IDENTIFICATION NUMBER - INDICATES POINT OF INTERSECTION – INDICATES OFFICIAL RECORDS BOOK - INDICATES PUBLIC UTILITY EASEMENT INDICATES LINE 1 OF THE LINE TABLE INDICATES STATE PLANE COORDINATES INDICATES LAKE MAINTENANCE EASEMENT INDICATES POINT OF REVERSE CURVATURE INDICATES CURVE 1 OF THE CURVE TABLE - INDICATES POINT OF COMPOUND CURVATURE B.S.U.E. — INDICATES BONITA SPRINGS UTILITIES EASEMENT F.P.L.E. - INDICATES FLORIDA POWER AND LIGHT EASEMENT P.R.M. - INDICATES PERMANENT REFERENCE MONUMENT 5/8" IRON ROD AND CAP STAMPED P.R.M. BANKS ENG. LB 6690

#### SYMBOL LEGEND

 – INDICATES PERMANENT CONTROL POINT (P.C.P.) NAIL AND METAL DISK BEARING THE SURVEYOR'S CERTIFICATE NUMBER. TO BE SET IN ACCORDANCE WITH F.S. SECTION 177.091

- INDICATES BEGINNING OF CURVE OR ANGLE BREAK - INDICATES FOUND PERMANENT REFERENCE MONUMENT 4"X4" CONCRETE MONUMENT STAMPED "P.R.M. BARRACO & ASSOC. LB 6940" UNLESS OTHERWISE SHOWN

PUBLIC RECORDS OF LEE COUNTY, FLORIDA

S.P.R.M. - INDICATES SET PERMANENT REFERENCE MONUMENT 5/8" IRON

ROD AND CAP STAMPED P.R.M. BANKS ENG. LB 6690

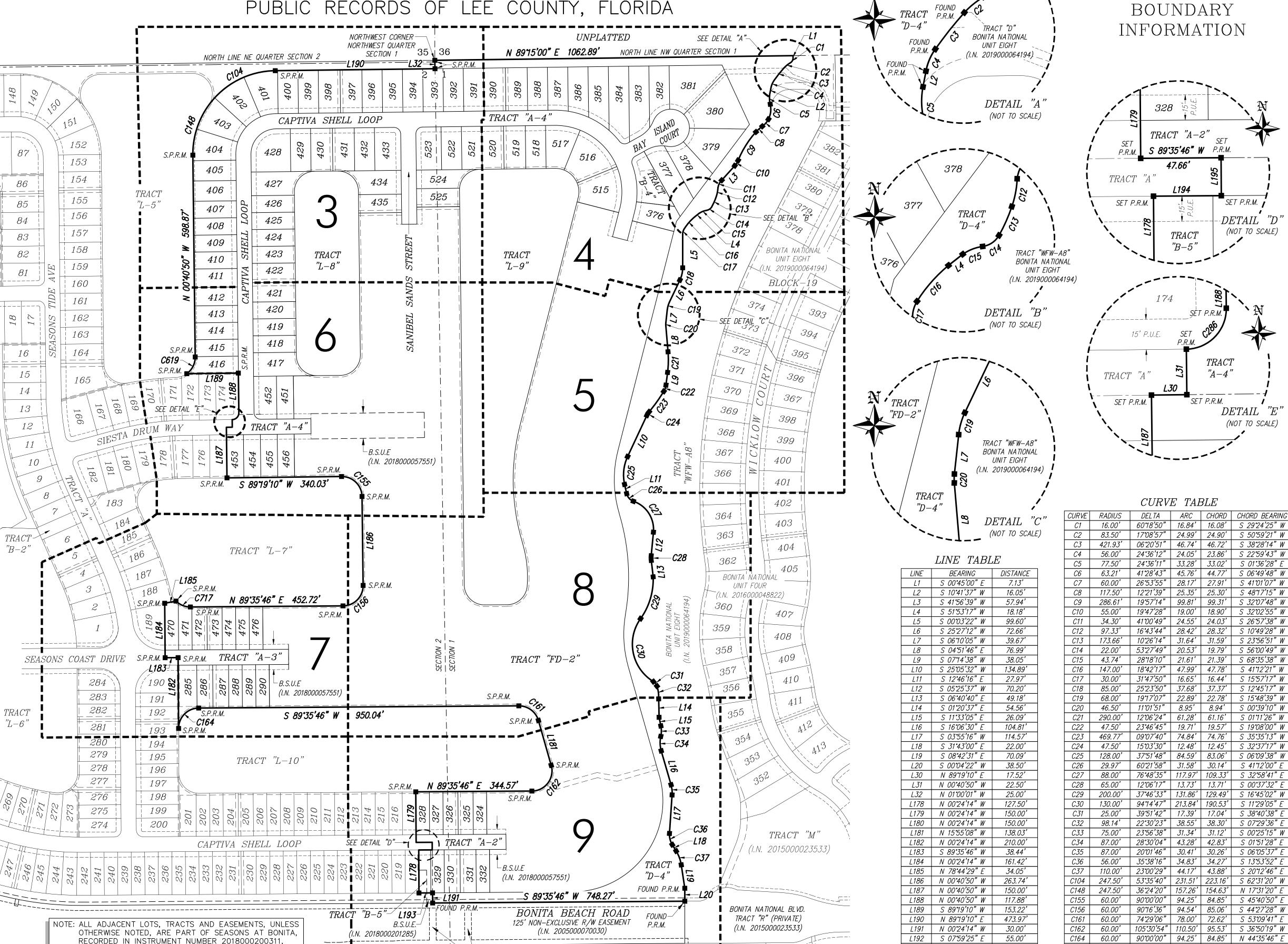
# SEASONS AT BONITA PHASE TWO

A SUBDIVISION LYING IN SECTIONS 1 AND 2, TOWNSHIP 48 SOUTH, RANGE 26 EAST

CITY OF BONITA SPRINGS, LEE COUNTY, FLORIDA,

BEING A REPLAT OF TRACT "B-3", TRACT "FD", TRACT "D-4", TRACT "L-8", AND TRACT "L-9", SEASONS AT BONITA, RECORDED IN INSTRUMENT NUMBER 2018000200311,

PUBLIC RECORDS OF LEE COUNTY, FLORIDA



U.E. (I.N. 2008000045685)

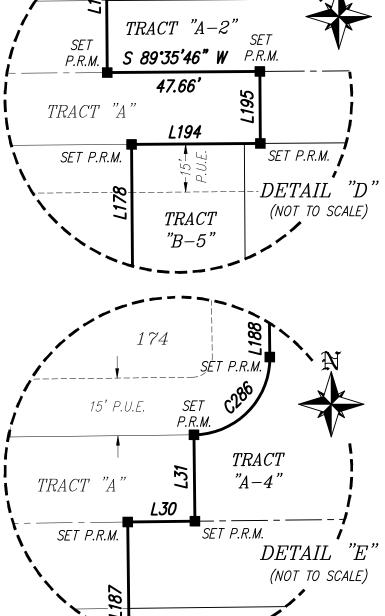
KEY MAP, SHEET INDEX AND OVERALL BOUNDARY INFORMATION

SHEET 2 OF 9

INSTRUMENT NUMBER

1 8975'00" E 1062.89'

NW QUARTER SECTION 1



CURVE TABLE

C1 | 16.00' | 60°18'50" | 16.84' | 16.08' | S 29°24'25" W C2 83.50' 17'08'57" 24.99' 24.90' S 50'59'21" W

C3 421.93' 06°20'51" 46.74' 46.72' S 38°28'14" W C4 56.00' 24°36'12" 24.05' 23.86' S 22°59'43" W C5 | 77.50' | 24°36'11" | 33.28' | 33.02' | S 01°36'28" E C6 63.21' 41'28'43" 45.76' 44.77' S 06'49'48" W C7 60.00' 26°53'55" 28.17' 27.91' S 41°01'07" W C8 | 117.50' | 12°21'39" | 25.35' | 25.30' | S 48°17'15" W C9 | 286.61' | 19°57'14" | 99.81' | 99.31' | S 32°07'48" W C10 55.00' 19°47'28" 19.00' 18.90' S 32°02'55" W C11 | 34.30' | 41°00'49" | 24.55' | 24.03' | S 26°57'38" W C12 | 97.33' | 16°43'44" | 28.42' | 28.32' | S 10°49'28" W C13 | 173.66' | 10°26'14" | 31.64' | 31.59' | S 23°56'51" W C14 | 22.00' | 53°27'49" | 20.53' | 19.79' | S 56°00'49" W C15 | 43.74' | 28'18'10" | 21.61' | 21.39' | S 68'35'38" W C16 | 147.00' | 18°42'17" | 47.99' | 47.78' | S 41°12'21" W C17 30.00' 31'47'50" 16.65' 16.44' S 15'57'17" W C18 85.00' 25°23'50" 37.68' 37.37' S 12°45'17" W C19 | 68.00' | 19°17'07" | 22.89' | 22.78' | S 15°48'39" W C20 46.50' 11'01'51" 8.95' 8.94' S 00'39'10" W

C21 | 290.00' | 12°06'24" | 61.28' | 61.16' | S 01°11'26" W C22 | 47.50' | 23°46'45" | 19.71' | 19.57' | S 19°08'00" W C23 | 469.77' | 09°07'40" | 74.84' | 74.76' | S 35°35'13" W C24 47.50' 15°03'30" 12.48' 12.45' S 32°37'17" W C25 | 128.00' | 37\*51'48" | 84.59' | 83.06' | S 06\*09'38" W C26 | 29.97' | 60°21'58" | 31.58' | 30.14' | S 41°12'00" E C27 | 88.00' | 76°48'35" | 117.97' | 109.33' | S 32°58'41". C28 | 65.00' | 12°06'17" | 13.73' | 13.71' | S 00°37'32" E C29 | 200.00' | 37\*46'33" | 131.86' | 129.49' | S 16\*45'02" W C30 | 130.00' | 94°14'47" | 213.84' | 190.53' | S 11°29'05" C31 | 25.00' | 39\*51'42" | 17.39' | 17.04' | S 38\*40'38" C32 98.14' 22'30'23" 38.55' 38.30' S 07'29'36" C33 75.00' 23°56'38" 31.34' 31.12' S 00°25'15" W C34 | 87.00' | 28°30'04" | 43.28' | 42.83' | \$ 01°51'28" E C35 87.00' 20'01'46" 30.41' 30.26' S 06'05'37" C36 56.00' 35°38′16" 34.83' 34.27' S 13°53′52" C37 | 110.00' | 23°00'29" | 44.17' | 43.88' | S 20°12'46" E C104 247.50' 53°35'40" 231.51' 223.16' S 62°31'20" W

C619 60.00' 55'09'29" 57.76' 55.56' N 26'53'55" E

C717 60.00' 45°21'07" 47.49' 46.26' S 67°43'40" E

C148 247.50' 36°24'20" 157.26' 154.63' N 17°31'20" C155 | 60.00' | 90°00'00" | 94.25' | 84.85' | S 45°40'50" E C156 | 60.00' | 90°16'36" | 94.54' | 85.06' | S 44°27'28" W 60.00' | 74°29'06" | 78.00' | 72.62' | S 53°09'41" E C162 | 60.00' | 105°30'54" | 110.50' | 95.53' | S 36°50'19" W C164 | 60.00' | 90°00'00" | 94.25' | 84.85' | N 44°35'46" | C286 | 20.00' | 90°00'00" | 31.42' | 28.28' | N 44\*19'10" E L193 | S 89°35'46" W | 40.20'

L194 | N 89°35'46" E | 40.20'

L195 N 00°24'14" W 22.50'

INSTRUMENT NUMBER SEASONS AT BONITA PHASE TWO THIS INSTRUMENT WAS PREPARED BY SHEET 3 OF 9 A SUBDIVISION LYING IN SECTIONS 1 AND 2, TOWNSHIP 48 SOUTH, RANGE 26 EAST CITY OF BONITA SPRINGS, LEE COUNTY, FLORIDA, **ENGINEERING** BEING A REPLAT OF TRACT "B-3", TRACT "FD", TRACT "D-4", PROFESSIONAL ENGINEERS, PLANNERS, & LAND SURVEYORS SERVING THE STATE OF FLORIDA TRACT "L-8", AND TRACT "L-9", SEASONS AT BONITA, 10511 SIX MILE CYPRESS PARKWAY - SUITE 101 FORT MYERS, FLORIDA 33966 PHONE: 239-939-5490 FAX: 239-939-2523 RECORDED IN INSTRUMENT NUMBER 2018000200311, FLORIDA BUSINESS CERTIFICATE NUMBER LB 6690 KEY MAP PUBLIC RECORDS OF LEE COUNTY, FLORIDA NOTE: ALL ADJACENT LOTS, TRACTS AND EASEMENTS, UNLESS OTHERWISE NOTED, ARE - NORTHWEST CORNER PART OF SEASONS AT BONITA, RECORDED IN NORTHWEST QUARTER INSTRUMENT NUMBER 2018000200311, SECTION 1 PUBLIC RECORDS OF LEE COUNTY, FLORIDA ACCESS ROAD EASEMENT UNPLATTED (I.N. 2018000045566) N 8975'00" E 1062.89' N 89°19'10" E 2629.54' NORTH LINE NE QUARTER SECTION 2 NORTH LINE NW QUARTER SECTION (COMMON AREA) (D.E. & I.E.) N 89°15'00" E 851.74' S 8979'10" W 473.97' P.R.M. *36.48*' 60.20' TRACT "D-1" (COMMON AREA) P.R.M. (D.E. & I.E.) 401 402 \_15' P.U.E. 15' D.E. 🖚 LINE TABLE *36.43*′ ] *23.81*′ LINE BEARING DISTANCE N 89°15'00" E 352.30' N 89°19'10" E 473.92' L32 N 01°00'01" W 25.00' L126 N 89°19'10" E 38.94' N 89°15'00" E 352.31' N 89°19'10" E CAPTIVA SHELL LOOP 403 N 89°19'10" E 392.51 (PRIVATE R/W) CURVE TABLE N 89°15'00" E 352.32' (P.U.E., D.E. & I.E.) N 89°19'10" E 350.01' CURVE RADIUS DELTA ARC CHORD CHORD BEARING C104 247.50' 53°35'40" 231.51' 223.16' S 62°31'20" W C148 247.50' 36°24'20" 157.26' 154.63' N 17°31'20" E 22.50' | 15' D.E. 🖚 └ *15' P.U.E.* └ *15' P.U.E.* C411 60.00' 89°55'50" 94.18' 84.80' N 44°17'05" F 432 433 C456 65.00' 20°09'49" 22.87' 22.76' N 25°38'35" E 22.50' 22.50' C512 20.00' 90°00'00" 31.42' 28.28' S 45°40'50" E P.R.M. C513 20.00' 90'00'00" 31.42' 28.28' N 44'19'10" N 89°19'10" E 127.50' C534 97.50' 90'00'00" 153.15' 137.89' S 44'19'10" W ---- 15' P.U.E. 7.5'-15' P.U.E.─<del>-</del> | C610 | 120.00' | 22°05'16" | 46.26' | 45.97' | S 78°16'32" W C611 247.50' 22°05'16" 95.41' 94.82' N 78°16'32" E C612 | 120.00' | 24°47'26" | 51.92' | 51.52' | N 54°50'11" E 60.20° 75.21**'** *77.70*' 49.60' 405 117.51 | C613 | 247.50' | 24°47'26" | 107.09' | 106.25' | N 54°50'11" E N 89°15'00" E 223.99' S 89°15'00" W 187.43' N 8919'10" E 187.50' N 89°19'10" E 
 C614
 120.00'
 24\*59'48"
 52.35'
 51.94'
 \$ 29\*56'35" W

 C615
 247.50'
 06\*42'59"
 29.01'
 29.00'
 N 39\*04'59" E
 S 89°19'10" W 187.50' C616 247.50' 18\*16'49" 78.97' 78.63' S 26\*35'05" W N 89°19'10" E 127.50' 
 C617
 120.00'
 18°07'31"
 37.96'
 37.80'
 \$ 08°22'55" W

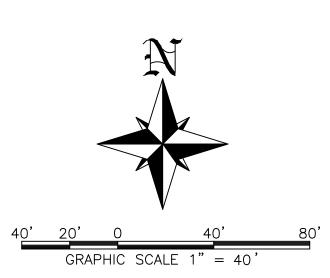
 C618
 247.50'
 18°07'31"
 78.30'
 77.97'
 \$ 08°22'55" W
 427 434 15' P.U.E.── TRACT "L-5" S 89°19'10" W 127.69' DRAINAGE EASEMENT 406 (I.N. 2018000093909) LEGEND N 89°19'10" E 127.50' (LAKE) S 8919'10" W 127.50' (D.E., I.E. & L.M.E.) – INDICATES PAGE - INDICATES IRON ROD N 89°19'10" E 127.50' - INDICATES CENTERLINE INDICATES NON-RADIAL - S 89°19'10" W 127.50' 🖥 - INDICATES RADIUS POINT - INDICATES NOT TO SCALE S 89°19'10" W 127.50' N 89°19'10" E 127.50' - INDICATES RIGHT-OF-WAY 76 – INDICATES LOT NUMBER 76 U.E. INDICATES UTILITY EASEMENT N 8919'10" E 127.50' LB - INDICATES LICENSED BUSINESS **→** 5' D.E. P.T. – INDICATES POINT OF TANGENCY & L.M.E. INDICATES ROADWAY EASEMENT & L.M.E. D.E. INDICATES DRAINAGE EASEMENT N 89°19'10" E S 89°19'10" W 127.50' & L.M.E. INDICATES INSTRUMENT NUMBER 45.00° 5' D.E. INDICATES IRRIGATION EASEMENT & L.M.E. INDICATES CONCRETE MONUMENT N 89°19'10" E 127.50' TRACT "L-9" INDICATES POINT OF CURVATURE 424 (LAKE) ID.# - INDICATES IDENTIFICATION NUMBER (D.E., I.E. & L.M.E.) - INDICATES POINT OF INTERSECTION 409 O.R. - INDICATES OFFICIAL RECORDS BOOK S 89°19'10" W 127.50' P.U.E. - INDICATES PUBLIC UTILITY EASEMENT TRACT "L-8" TRACT "FD-2" – INDICATES LINE 1 OF THE LINE TABLE (FUTURE DEVELOPMENT) (LAKE) S.P.C. - INDICATES STATE PLANE COORDINATES N 89°19'10" E 127.50' (D.E., I.E. & L.M.E.) L.M.E. - INDICATES LAKE MAINTENANCE EASEMENT P.R.C. - INDICATES POINT OF REVERSE CURVATURE C1 - INDICATES CURVE 1 OF THE CURVE TABLE 410 P.C.C. - INDICATES POINT OF COMPOUND CURVATURE S 89°19'10" W 127.50' B.S.U.E. - INDICATES BONITA SPRINGS UTILITIES EASEMENT F.P.L.E. - INDICATES FLORIDA POWER AND LIGHT EASEMENT N 89°19'10" E 127.50' P.R.M. - INDICATES PERMANENT REFERENCE MONUMENT 5/8" IRON ROD AND CAP STAMPED P.R.M. BANKS ENG. LB 6690 S.P.R.M. - INDICATES SET PERMANENT REFERENCE MONUMENT 5/8" IRON ROD AND CAP STAMPED P.R.M. BANKS ENG. LB 6690 411 SYMBOL LEGEND S 8919'10" W 127.50' - INDICATES PERMANENT CONTROL POINT (P.C.P.), MATCHLINE - SEE SHEET 6 OF 9 N 89°19'10" E 127.50' NAIL AND METAL DISK BEARING THE SURVEYOR'S CERTIFICATE NUMBER. TO BE SET IN ACCORDANCE WITH F.S. SECTION 177.091 - INDICATES BEGINNING OF CURVE OR ANGLE BREAK 421 - INDICATES FOUND PERMANENT REFERENCE MONUMENT 412 4"X4" CONCRETE MONUMENT STAMPED "P.R.M. BARRACO & ASSOC. LB 6940" UNLESS OTHERWISE SHOWN

THIS INSTRUMENT WAS PREPARED BY ENGINEERING

PROFESSIONAL ENGINEERS, PLANNERS, & LAND SURVEYORS SERVING THE STATE OF FLORIDA

10511 SIX MILE CYPRESS PARKWAY - SUITE 101 FORT MYERS, FLORIDA 33966 PHONE: 239-939-5490 FAX: 239-939-2523 FLORIDA BUSINESS CERTIFICATE NUMBER LB 6690

NOTE: ALL ADJACENT LOTS, TRACTS AND EASEMENTS, UNLESS OTHERWISE NOTED, ARE PART OF SEASONS AT BONITA, RECORDED IN INSTRUMENT NUMBER 2018000200311, PUBLIC RECORDS OF LEE COUNTY, FLORIDA



#### LINE TABLE

LINE	BEARING	DISTANCE
L1	S 00°45'00" E	7.13'
L2	S 10°41'37" W	16.05'
L3	S 41°56'39" W	<i>57.94</i> '
L4	S 51°53'17" W	18.18'
L5	S 00°03'22" W	99.60'
L6	S 25°27'12" W	<i>72.66</i> '
L124	N 82°00'35" E	<i>40.57</i> °
L125	N 82°00'35" E	40.97
L192	S 07°59'25" E	<i>55.00</i> '

#### LEGEND

 INDICATES PAGE INDICATES IRON ROD INDICATES CENTERLINE INDICATES NON-RADIAL INDICATES RADIUS POINT - INDICATES NOT TO SCALE - INDICATES RIGHT-OF-WAY - INDICATES LOT NUMBER 76 U.E. INDICATES UTILITY EASEMENT LB - INDICATES LICENSED BUSINESS P.T. INDICATES POINT OF TANGENCY INDICATES ROADWAY EASEMENT D.E. - INDICATES DRAINAGE EASEMENT INDICATES INSTRUMENT NUMBER - INDICATES IRRIGATION EASEMENT - INDICATES CONCRETE MONUMENT - INDICATES POINT OF CURVATURE - INDICATES IDENTIFICATION NUMBER - INDICATES POINT OF INTERSECTION - INDICATES OFFICIAL RECORDS BOOK - INDICATES PUBLIC UTILITY EASEMENT INDICATES LINE 1 OF THE LINE TABLE S.P.C. - INDICATES STATE PLANE COORDINATES - INDICATES LAKE MAINTENANCE EASEMENT INDICATES POINT OF REVERSE CURVATURE INDICATES CURVE 1 OF THE CURVE TABLE P.C.C. - INDICATES POINT OF COMPOUND CURVATURE B.S.U.E. - INDICATES BONITA SPRINGS UTILITIES EASEMENT F.P.L.E. - INDICATES FLORIDA POWER AND LIGHT EASEMENT P.R.M. - INDICATES PERMANENT REFERENCE MONUMENT 5/8" IRON ROD AND CAP STAMPED P.R.M. BANKS ENG. LB 6690 S.P.R.M. - INDICATES SET PERMANENT REFERENCE MONUMENT 5/8" IRON ROD AND CAP STAMPED P.R.M. BANKS ENG. LB 6690

#### SYMBOL LEGEND

 INDICATES PERMANENT CONTROL POINT (P.C.P.) NAIL AND METAL DISK BEARING THE SURVEYOR'S CERTIFICATE NUMBER. TO BE SET IN ACCORDANCE WITH F.S. SECTION 177.091

- INDICATES BEGINNING OF CURVE OR ANGLE BREAK - INDICATES FOUND PERMANENT REFERENCE MONUMENT 4"X4" CONCRETE MONUMENT STAMPED "P.R.M. BARRACO & ASSOC. LB 6940" UNLESS OTHERWISE SHOWN

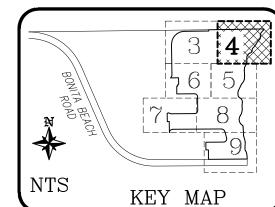
### SEASONS AT BONITA PHASE TWO

A SUBDIVISION LYING IN SECTIONS 1 AND 2, TOWNSHIP 48 SOUTH, RANGE 26 EAST

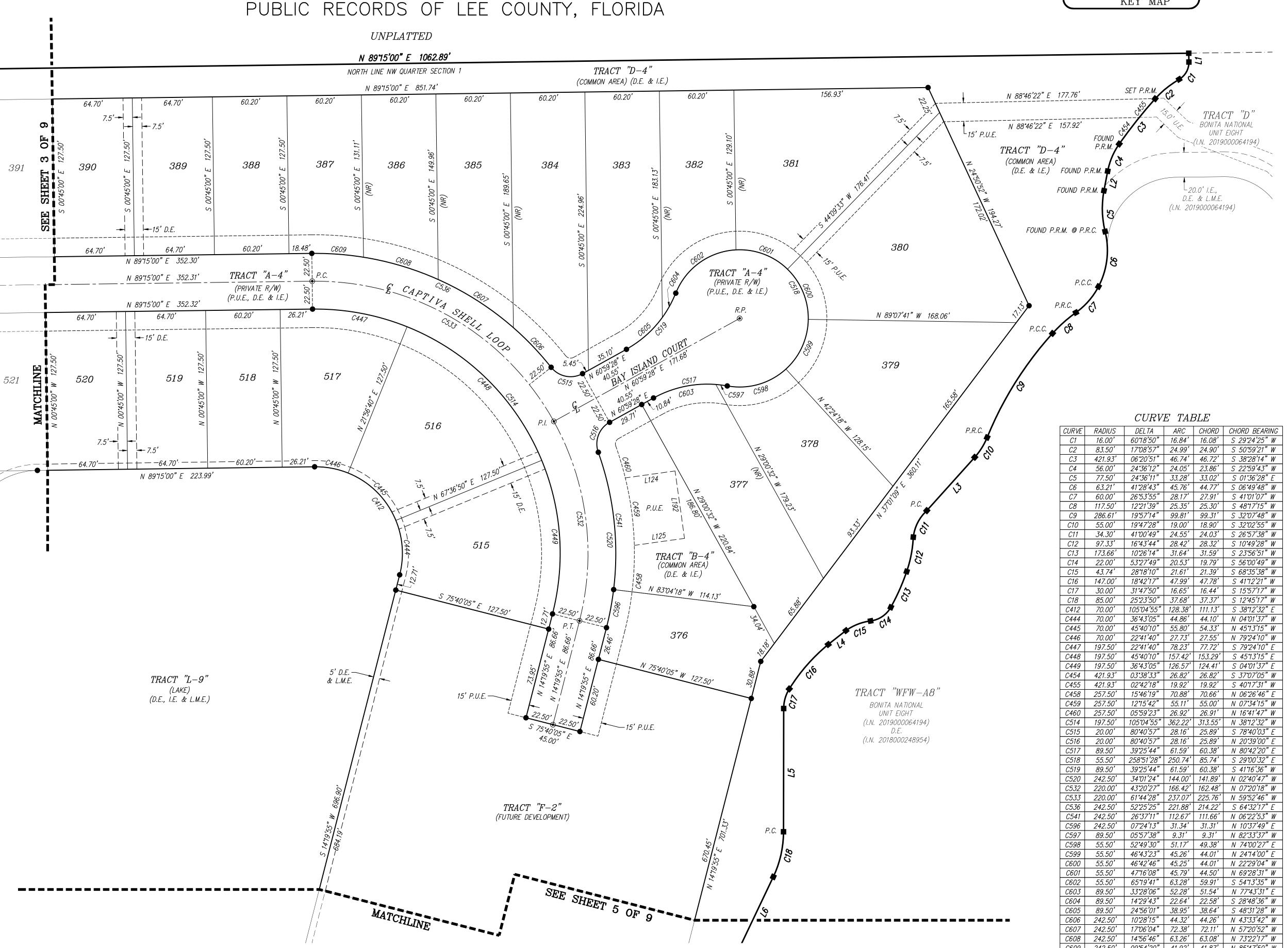
CITY OF BONITA SPRINGS, LEE COUNTY, FLORIDA, BEING A REPLAT OF TRACT "B-3", TRACT "FD", TRACT "D-4", TRACT "L-8", AND TRACT "L-9", SEASONS AT BONITA, RECORDED IN INSTRUMENT NUMBER 2018000200311,

#### INSTRUMENT NUMBER

SHEET 4 OF 9



C609 | 242.50' | 09°54'20" | 41.92' | 41.87' | N 85°47'50" W



THIS INSTRUMENT WAS PREPARED BY:
ALLEN M. VOSE III, P.S.M. LS7191

BANKS
ENGINEERING

PROFESSIONAL ENGINEERS, PLANNERS, & LAND SURVEYORS
SERVING THE STATE OF FLORIDA

10511 SIX MILE CYPRESS PARKWAY - SUITE 101
FORT MYERS, FLORIDA 33966
PHONE: 239-939-5490 FAX: 239-939-2523
FLORIDA BUSINESS CERTIFICATE NUMBER LB 6690

NOTE: ALL ADJACENT LOTS, TRACTS AND
EASEMENTS, UNLESS OTHERWISE NOTED, ARE
PART OF SEASONS AT BONITA, RECORDED IN
INSTRUMENT NUMBER 2018000200311,
PUBLIC RECORDS OF LEE COUNTY, FLORIDA

# 40' 20' 0 40' 80' GRAPHIC SCALE 1" = 40'

#### LINE TABLE

LINE	BEARING	DISTANCE
L6	S 25°27′12″ W	72.66'
L7	S 06°10'05" W	<i>39.67</i> '
L8	S 04°51'46" E	<i>76.99</i> '
L9	S 0714'38" W	<i>38.05</i> '
L10	S 25°05'32" W	134.89'
L11	S 12°46'16" E	<i>27.97</i> '
	L6 L7 L8 L9 L10	L6

#### CURVE TABLE

CURVE	RADIUS	DELTA	ARC	CHORD	CHORD BEARING
C19	68.00°	19 <b>°</b> 17'07"	22.89'	22.78'	S 15°48′39″ W
C20	<i>46.50</i> ′	11°01'51"	8.95'	8.94'	S 00°39'10" W
C21	290.00'	12°06'24"	61.28'	61.16	S 01°11'26" W
C22	<i>47.50</i> ′	23°46'45"	19.71'	19.57'	S 19°08'00" W
C23	469.77'	09°07'40"	74.84	<i>74.76</i> '	S 35°35'13" W
C24	<i>47.50</i> ′	15°03'30"	12.48'	12.45'	S 32°37'17" W
C25	128.00'	<i>37°51'48"</i>	84.59	<i>83.06</i> '	S 06°09'38" W
C26	29.97'	60°21'58"	31.58'	30.14	S 41°12'00" E
C27	<i>88.00</i> ′	76°48'35"	117.97'	109.33'	S 32°58'41" E
C413	<i>650.00</i> '	31°07'36"	<i>353.12</i> ′	<i>348.79</i> '	S 01°13'53" E

#### C540 350.00' 31°07'36" 190.14' 187.81' N 01°13'53" W

#### LEGEND

 INDICATES PAGE INDICATES IRON ROD INDICATES CENTERLINE INDICATES NON-RADIAL R.P. - INDICATES RADIUS POINT INDICATES NOT TO SCALE R/W - INDICATES RIGHT-OF-WAY 76 – INDICATES LOT NUMBER 76 U.E. INDICATES UTILITY EASEMENT LB INDICATES LICENSED BUSINESS P.T. – INDICATES POINT OF TANGENCY INDICATES ROADWAY EASEMENT D.E. - INDICATES DRAINAGE EASEMENT INDICATES INSTRUMENT NUMBER INDICATES IRRIGATION EASEMENT INDICATES CONCRETE MONUMENT P.C. - INDICATES POINT OF CURVATURE ID.# - INDICATES IDENTIFICATION NUMBER INDICATES POINT OF INTERSECTION O.R. - INDICATES OFFICIAL RECORDS BOOK P.U.E. - INDICATES PUBLIC UTILITY EASEMENT

L1 - INDICATES LINE 1 OF THE LINE TABLE
S.P.C. - INDICATES STATE PLANE COORDINATES
L.M.E. - INDICATES LAKE MAINTENANCE EASEMENT
P.R.C. - INDICATES POINT OF REVERSE CURVATURE
C1 - INDICATES CURVE 1 OF THE CURVE TABLE
P.C.C. - INDICATES POINT OF COMPOUND CURVATURE
B.S.U.E. - INDICATES BONITA SPRINGS UTILITIES EASEMENT
F.P.L.E. - INDICATES FLORIDA POWER AND LIGHT EASEMENT

S.P.R.M. — INDICATES SET PERMANENT REFERENCE MONUMENT 5/8" IRON ROD AND CAP STAMPED P.R.M. BANKS ENG. LB 6690

SYMBOL LEGEND

- INDICATES PERMANENT CONTROL POINT (P.C.P.),
NAIL AND METAL DISK BEARING THE SURVEYOR'S
CERTIFICATE NUMBER. TO BE SET IN ACCORDANCE

P.R.M. - INDICATES PERMANENT REFERENCE MONUMENT 5/8" IRON

ROD AND CAP STAMPED P.R.M. BANKS ENG. LB 6690

WITH F.S. SECTION 177.091

- INDICATES BEGINNING OF CURVE OR ANGLE BREAK

- INDICATES FOUND PERMANENT REFERENCE MONUMENT

4"X4" CONCRETE MONUMENT STAMPED "P.R.M. BARRACO

& ASSOC. LB 6940" UNLESS OTHERWISE SHOWN

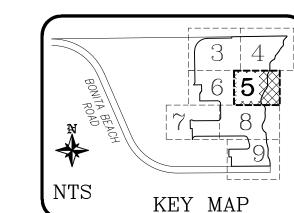
## SEASONS AT BONITA PHASE TWO

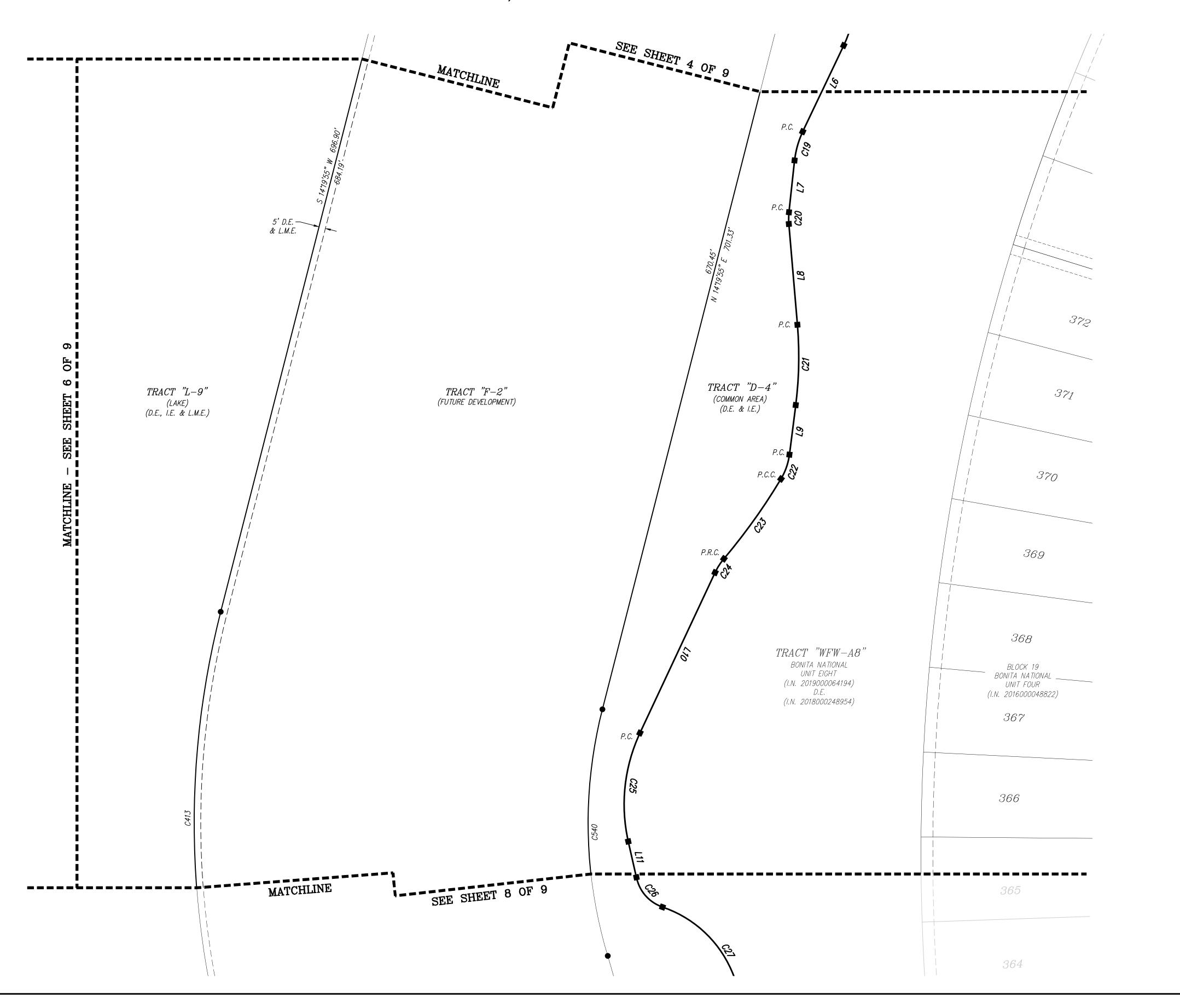
A SUBDIVISION LYING IN SECTIONS 1 AND 2, TOWNSHIP 48 SOUTH, RANGE 26 EAST

CITY OF BONITA SPRINGS, LEE COUNTY, FLORIDA,
BEING A REPLAT OF TRACT "B-3", TRACT "FD", TRACT "D-4",
TRACT "L-8", AND TRACT "L-9", SEASONS AT BONITA,
RECORDED IN INSTRUMENT NUMBER 2018000200311,
PUBLIC RECORDS OF LEE COUNTY, FLORIDA



SHEET 5 OF 9





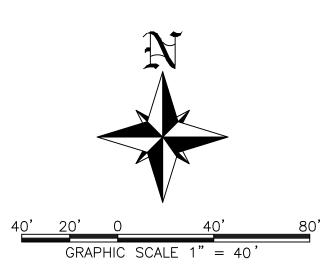
THIS INSTRUMENT WAS PREPARED BY:
ALLEN M. VOSE III, P.S.M. LS7191

BANKS
ENGINEERING

PROFESSIONAL ENGINEERS, PLANNERS, & LAND SURVEYORS
SERVING THE STATE OF FLORIDA

10511 SIX MILE CYPRESS PARKWAY - SUITE 101 FORT MYERS, FLORIDA 33966 PHONE: 239-939-5490 FAX: 239-939-2523 FLORIDA BUSINESS CERTIFICATE NUMBER LB 6690

NOTE: ALL ADJACENT LOTS, TRACTS AND
EASEMENTS, UNLESS OTHERWISE NOTED, ARE
PART OF SEASONS AT BONITA, RECORDED IN
INSTRUMENT NUMBER 2018000200311,
PUBLIC RECORDS OF LEE COUNTY, FLORIDA



#### LINE TABLE

LINE	BEARING	DISTANCE
L30	N 89°19'10" E	17.52'
L31	N 00°40′50" W	22.50'
L187	N 00°40′50" W	150.00'
L188	N 00°40'50" W	117.88'

#### CURVE TABLE

CURVE	RADIUS	<i>DELTA</i>	ARC	CHORD	CHORD BEARING
C155	60.00°	90°00'00"	94.25	84.85	S 45°40'50" E
C286	20.00'	90°00'00"	31.42'	28.28'	N 44°19'10" E
C409	60.00°	90°00'00"	94.25	84.85	S 44°19'10" W
C410	60.00'	90°00'00"	94.25	84.85'	N 45°40'50" W
C509	20.00'	90°00'00"	31.42'	28.28'	S 45°40'50" E
C619	60.00°	<i>55°09'29"</i>	<i>57.76</i> '	<i>55.56</i> '	N 26°53'55" E
C642	<i>65.00</i> ′	45°21'09"	51.45'	50.12	S 21°59'45" W

#### LEGEND

INDICATES PAGE

– INDICATES IRON ROD– INDICATES CENTERLINE

 INDICATES NON-RADIAL R.P. - INDICATES RADIUS POINT NTS - INDICATES NOT TO SCALE R/W - INDICATES RIGHT-OF-WAY 76 – INDICATES LOT NUMBER 76 U.E. INDICATES UTILITY EASEMENT LB - INDICATES LICENSED BUSINESS P.T. INDICATES POINT OF TANGENCY R.E. INDICATES ROADWAY EASEMENT D.E. - INDICATES DRAINAGE EASEMENT I.N. INDICATES INSTRUMENT NUMBER - INDICATES IRRIGATION EASEMENT INDICATES CONCRETE MONUMENT P.C. - INDICATES POINT OF CURVATURE ID.# - INDICATES IDENTIFICATION NUMBER P.I. - INDICATES POINT OF INTERSECTION O.R. - INDICATES OFFICIAL RECORDS BOOK P.U.E. - INDICATES PUBLIC UTILITY EASEMENT L1 - INDICATES LINE 1 OF THE LINE TABLE S.P.C. - INDICATES STATE PLANE COORDINATES L.M.E. - INDICATES LAKE MAINTENANCE EASEMENT P.R.C. - INDICATES POINT OF REVERSE CURVATURE C1 — INDICATES CURVE 1 OF THE CURVE TABLE P.C.C. - INDICATES POINT OF COMPOUND CURVATURE B.S.U.E. - INDICATES BONITA SPRINGS UTILITIES EASEMENT F.P.L.E. - INDICATES FLORIDA POWER AND LIGHT EASEMENT P.R.M. - INDICATES PERMANENT REFERENCE MONUMENT 5/8" IRON ROD AND CAP STAMPED P.R.M. BANKS ENG. LB 6690 S.P.R.M. — INDICATES SET PERMANENT REFERENCE MONUMENT 5/8"

#### SYMBOL LEGEND

– INDICATES PERMANENT CONTROL POINT (P.C.P.),
 NAIL AND METAL DISK BEARING THE SURVEYOR'S
 CERTIFICATE NUMBER. TO BE SET IN ACCORDANCE
 WITH F.S. SECTION 177.091

INDICATES BEGINNING OF CURVE OR ANGLE BREAK
 INDICATES FOUND PERMANENT REFERENCE MONUMENT
 4"X4" CONCRETE MONUMENT STAMPED "P.R.M. BARRACO
 & ASSOC. LB 6940" UNLESS OTHERWISE SHOWN

ROD AND CAP STAMPED P.R.M. BANKS ENG. LB 6690

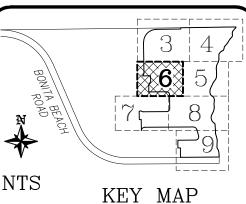
# SEASONS AT BONITA PHASE TWO

A SUBDIVISION LYING IN SECTIONS 1 AND 2, TOWNSHIP 48 SOUTH, RANGE 26 EAST

CITY OF BONITA SPRINGS, LEE COUNTY, FLORIDA, BEING A REPLAT OF TRACT "B-3", TRACT "FD", TRACT "D-4", TRACT "L-8", AND TRACT "L-9", SEASONS AT BONITA, RECORDED IN INSTRUMENT NUMBER 2018000200311,



INSTRUMENT NUMBER



	PUBLIC RECORDS OF LE	EE COUNTY, FLORIDA		NTS KEY MAP
TRACT "L-5"  DRAINAGE EASEMENT (I.N. 2018000093909)  (LAKE) (D.E., I.E. & L.M.E.)	411  N 8979'10" E 127.50'  412  N 8979'10" E 127.50'  15' P.U.E.  418  415	MATCHLINE — SEE SHEET 3 OF 9  7.50' — — — — — — — — — — — — — — — — — — —		
7.5' — 171 172  7.5' — 7.5' — 15' P.U.E.  TRACT "A" & 3500	173  174  174  174  174  174  174  175  176  177  178  179  179  179  179  179  179	5 8979'10" W 187.50'  50.20'  50.20'  50.58'  19'10" E 148.48'  19'10" E 148.48'	TRACT "FD-2" (FUTURE DEVELOPMENT)  370.520 M	5' D.E
15' D.E.—	76 175 000 N 251 N 391310 E 251.00  76 175 0.20' 50.20' 50.20'  77 175 0.20' 50.20' 50.20'  78 175 0.5., I.E. & L.M.E.  TRACT "L-7" DRAINAGE EASEMENT	50.20'  50.20'  N 8919'10"  N 8919'10"  N 8919'10"	E 336.53'	& L.M.E.)
	(I.N. 2018000093909) (LAKE) (D.E., I.E. & L.M.E.)  MATCHLINE — SEE SHEET 7 OF 9	N 00'50" W 263.74'	MATCHLINE — S	EE SHEET 8 OF 9

THIS INSTRUMENT WAS PREPARED BY:
ALLEN M. VOSE III, P.S.M. LS7191

BANGINEERING

PROFESSIONAL ENGINEERS, PLANNERS, & LAND SURVEYORS
SERVING THE STATE OF FLORIDA

10511 SIX MILE CYPRESS PARKWAY - SUITE 101
FORT MYERS, FLORIDA 33966
PHONE: 239-939-5490 FAX: 239-939-2523
FLORIDA BUSINESS CERTIFICATE NUMBER LB 6690

NOTE: ALL ADJACENT LOTS, TRACTS AND
EASEMENTS, UNLESS OTHERWISE NOTED, ARE
PART OF SEASONS AT BONITA, RECORDED IN
INSTRUMENT NUMBER 2018000200311,
PUBLIC RECORDS OF LEE COUNTY, FLORIDA

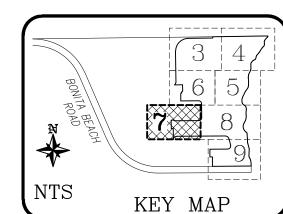
### SEASONS AT BONITA PHASE TWO

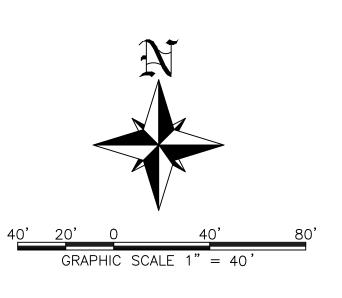
A SUBDIVISION LYING IN SECTIONS 1 AND 2, TOWNSHIP 48 SOUTH, RANGE 26 EAST

CITY OF BONITA SPRINGS, LEE COUNTY, FLORIDA,
BEING A REPLAT OF TRACT "B-3", TRACT "FD", TRACT "D-4",
TRACT "L-8", AND TRACT "L-9", SEASONS AT BONITA,
RECORDED IN INSTRUMENT NUMBER 2018000200311,
PUBLIC RECORDS OF LEE COUNTY, FLORIDA



SHEET 7 OF 9





#### LINE TABLE

LINE	BEARING	DISTANCE
L147	S 78°44'29" W	11.08'
L153	N 89°35'46" E	<i>57.00</i> °
L183	S 89°35'46" W	38.44'
L185	N 78°44'29" E	34.05'

#### CURVE TABLE

CURVE	RADIUS	<i>DEL TA</i>	ARC	CHORD	CHORD BEARING
C156	60.00°	9016'36"	94.54	<i>85.06</i> '	S 44°27'28" W
C164	60.00°	90°00'00"	94.25'	84.85'	N 44°35′46" E
C423	60.00°	08°34'06"	8.97'	8.96'	S 49°20'10" E
C424	60.00°	36°47'01"	<i>38.52</i> '	37.86'	S 72°00'43" E
C542	60.00°	85°24'41"	89.44	81.39'	N 42°18'07" E
C543	60.00°	04°35'19"	4.81'	4.80'	S 87°18'07" W
C622	<i>65.00</i> ′	45°07'10"	51.19'	49.87'	N 67°50'39" W
C717	60.00°	45°21'07"	47.49'	46.26'	S 67°43′40" E

#### LEGEND

 INDICATES PAGE INDICATES IRON ROD - INDICATES CENTERLINE INDICATES NON-RADIAL INDICATES RADIUS POINT - INDICATES NOT TO SCALE INDICATES RIGHT—OF—WAY 76 - INDICATES LOT NUMBER 76 U.E. INDICATES UTILITY EASEMENT LB - INDICATES LICENSED BUSINESS P.T. INDICATES POINT OF TANGENCY INDICATES ROADWAY EASEMENT D.E. INDICATES DRAINAGE EASEMENT INDICATES INSTRUMENT NUMBER INDICATES IRRIGATION EASEMENT - INDICATES CONCRETE MONUMENT - INDICATES POINT OF CURVATURE INDICATES IDENTIFICATION NUMBER - INDICATES POINT OF INTERSECTION - INDICATES OFFICIAL RECORDS BOOK P.U.E. - INDICATES PUBLIC UTILITY EASEMENT INDICATES LINE 1 OF THE LINE TABLE S.P.C. - INDICATES STATE PLANE COORDINATES L.M.E. - INDICATES LAKE MAINTENANCE EASEMENT P.R.C. - INDICATES POINT OF REVERSE CURVATURE - INDICATES CURVE 1 OF THE CURVE TABLE P.C.C. - INDICATES POINT OF COMPOUND CURVATURE B.S.U.E. - INDICATES BONITA SPRINGS UTILITIES EASEMENT F.P.L.E. - INDICATES FLORIDA POWER AND LIGHT EASEMENT P.R.M. - INDICATES PERMANENT REFERENCE MONUMENT 5/8" IRON ROD AND CAP STAMPED P.R.M. BANKS ENG. LB 6690 S.P.R.M. - INDICATES SET PERMANENT REFERENCE MONUMENT 5/8" IRON ROD AND CAP STAMPED P.R.M. BANKS ENG. LB 6690

#### SYMBOL LEGEND

 INDICATES PERMANENT CONTROL POINT (P.C.P.),
 NAIL AND METAL DISK BEARING THE SURVEYOR'S CERTIFICATE NUMBER. TO BE SET IN ACCORDANCE

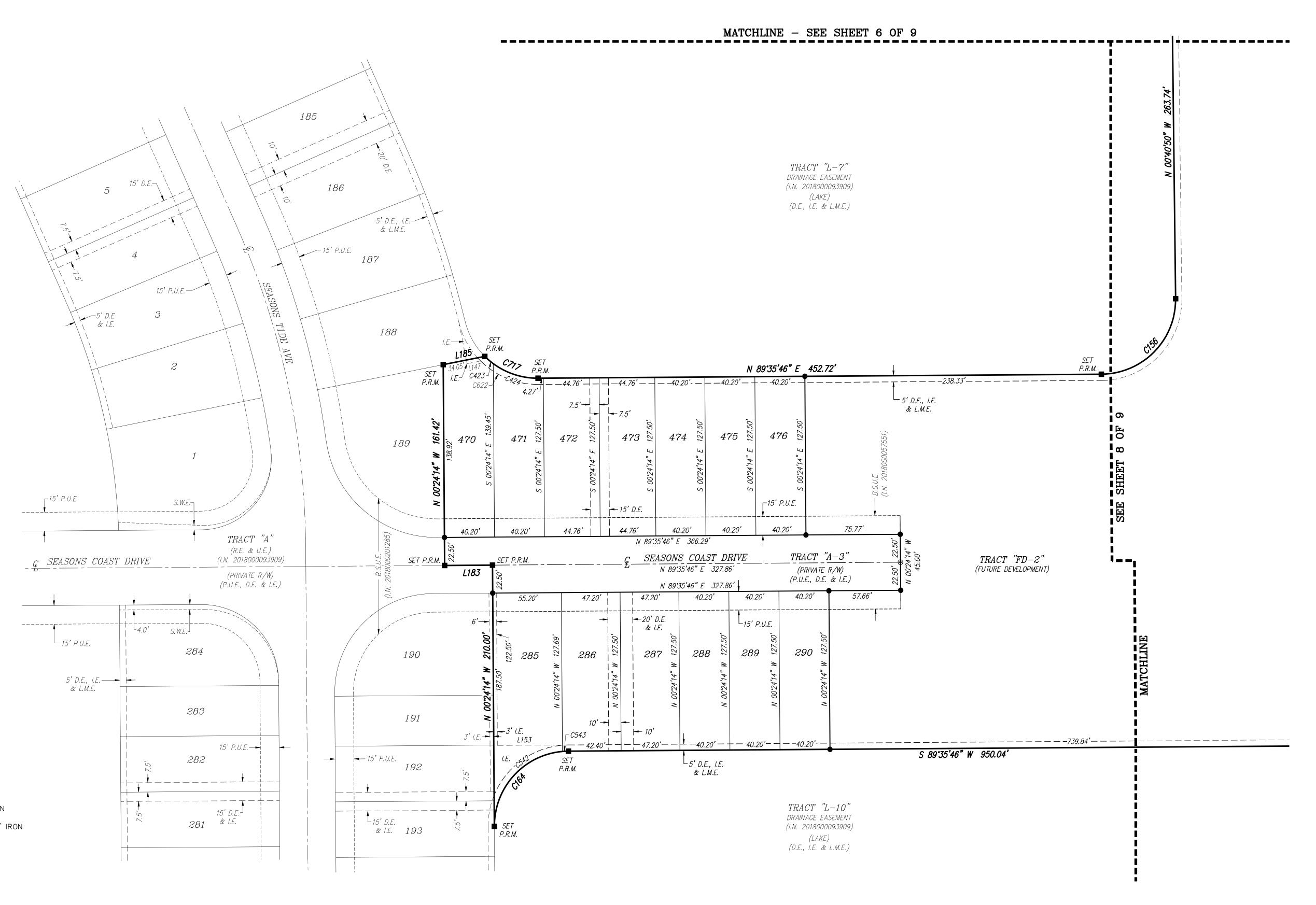
WITH F.S. SECTION 177.091

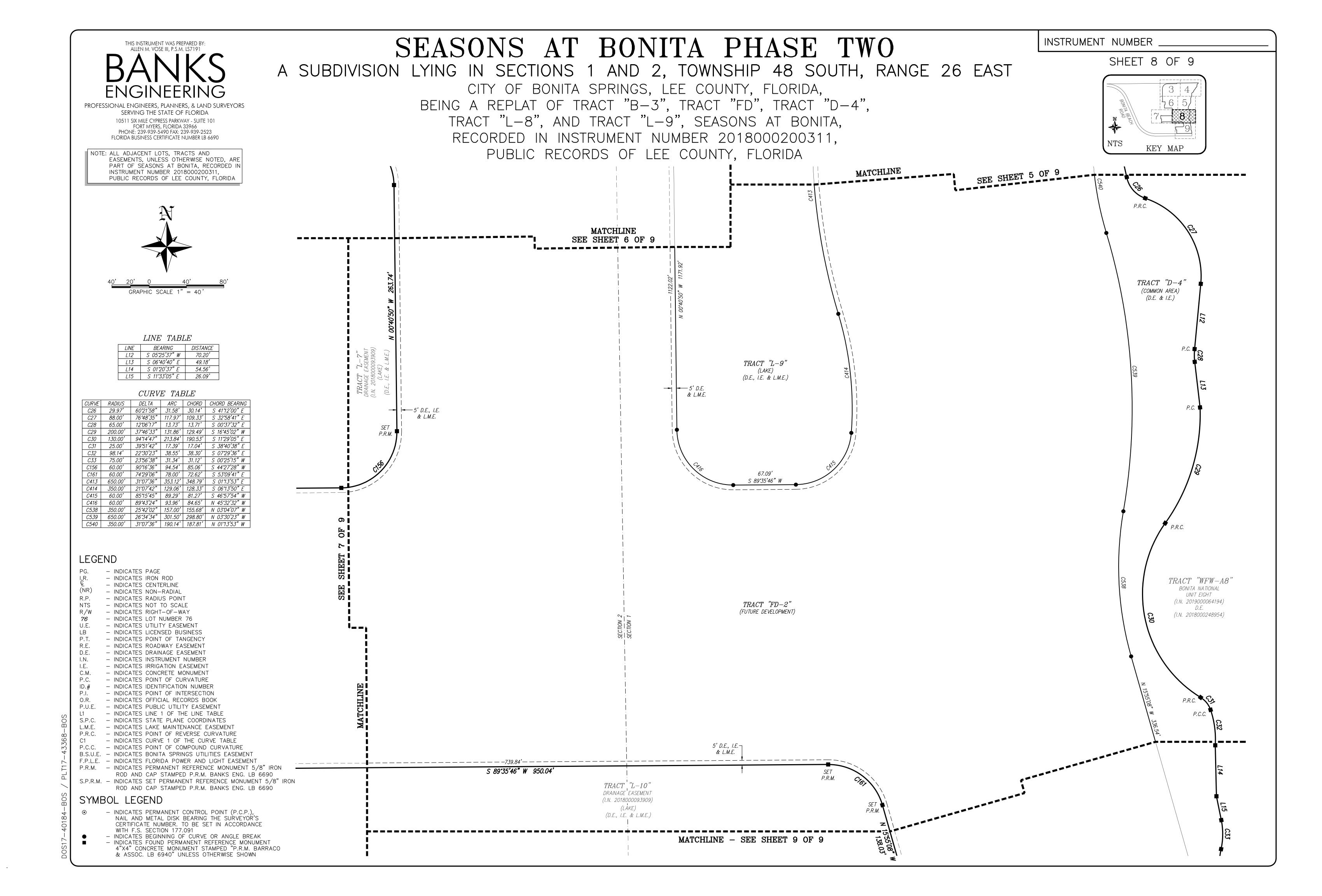
- INDICATES BEGINNING OF CURVE OR ANGLE BREAK

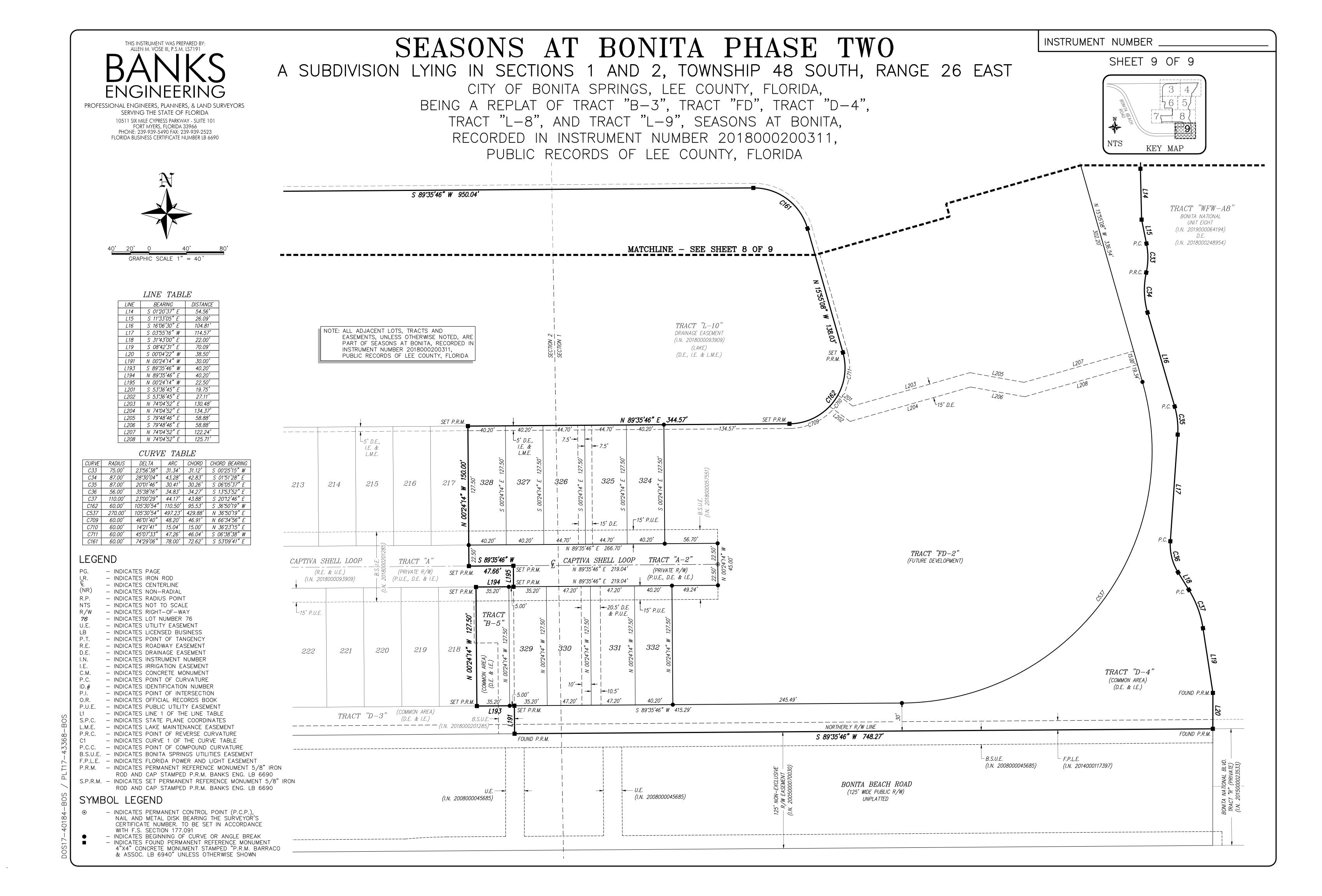
- INDICATES FOUND PERMANENT REFERENCE MONUMENT

4"X4" CONCRETE MONUMENT STAMPED "P.R.M. BARRACO

& ASSOC. LB 6940" UNLESS OTHERWISE SHOWN







# EAST BONITA BEACH ROAD COMMUNITY DEVELOPMENT DISTRICT FINANCIAL STATEMENTS UNAUDITED OCTOBER 31, 2020

# EAST BONITA BEACH ROAD COMMUNITY DEVELOPMENT DISTRICT BALANCE SHEET OCTOBER 31, 2020

	(	General Fund		bt Service ries 2018	Р	Capital rojects ies 2018		Total ernmental Funds
ASSETS	_		_		_		_	
Cash	\$	477	\$	-	\$	-	\$	477
Reserve 2018		-		169,062		-		169,062
Revenue 2018		-		226,068		-		226,068
Construction 2018		-		-		2,903		2,903
Assessments receivable								
SHR Bonita Springs LLC		59,577		-		-		59,577
Due from general fund	_	-		122	_	- 0.000		122
Total assets	\$	60,054	\$	395,252	\$	2,903	\$	458,209
LIABILITIES & FUND BALANCES Liabilities:								
Accounts payable	\$	39,823	\$	-	\$	-	\$	39,823
Due to other funds								
Debt service		122				-		122
Total liabilities		39,945						39,945
DEFERRED INFLOWS OF RESOURCES								
Deferred receipts		59,577		-				59,577
Total deferred inflows of resources		59,577		-				59,577
Fund balances: Restricted for:								
Debt service		-		395,252		-		395,252
Capital projects		-		-		2,903		2,903
Unassigned		(39,468)		_				(39,468)
Total fund balances		(39,468)		395,252		2,903		358,687
Total liabilities, deferred inflow of resources	•	00.054	•	005.053	•	0.000	•	450.000
and fund balances	\$	60,054	\$	395,252	\$	2,903	\$	458,209

# EAST BONITA BEACH ROAD COMMUNITY DEVELOPMENT DISTRICT STATEMENT OF REVENUES, EXPENDITURES, AND CHANGES IN FUND BALANCES GENERAL FUND FOR THE PERIOD ENDED OCTOBER 31, 2020

	Current	Year		% of
	Month	to Date	Budget	Budget
REVENUES				
Assessment levy: on-roll	\$ -	\$ -	\$ 68,471	0%
Assessment levy: off-roll	-	-	62,988	0%
Total revenues			131,459	0%
EXPENDITURES				
Professional & administrative fees				
Management fees	4,000	4,000	48,000	8%
Supervisor fees	200	200	600	33%
Audit	-	-	5,000	0%
Dissemination agent fees	83	83	1,000	8%
Trustee	4,031	4,031	5,000	81%
Arbitrage rebate calculation	-	-	1,200	0%
Legal fees	-	-	12,000	0%
Engineering	-	-	5,000	0%
Postage	-	-	200	0%
Insurance	5,381	5,381	5,300	102%
Legal advertising	-	-	1,000	0%
Other current charges	65	65	685	9%
Annual district filing fee	-	-	175	0%
Website	705	705	705	100%
ADA website compliance	-	-	200	0%
Preserve maint., monitoring & reporting	-	-	15,000	0%
Intergovernmental: shared maintenance costs	-	-	29,680	0%
Total professional & administrative fees	14,465	14,465	130,745	11%
Other fees and charges				
Tax collector	-	-	426	0%
Property appraiser	-	-	284	0%
Total other fees and charges			710	0%
Total expenditures	14,465	14,465	131,455	11%
Excess/(deficiency) of revenues				
over/(under) expenditures	(14,465)	(14,465)	4	
Fund balance - beginning	(25,003)	(25,003)	16,089	
Fund balance - ending	\$ (39,468)	\$ (39,468)	\$ 16,093	

# EAST BONITA BEACH ROAD COMMUNITY DEVELOPMENT DISTRICT STATEMENT OF REVENUES, EXPENDITURES, AND CHANGES IN FUND BALANCES DEBT SERVICE FUND: SERIES 2018 FOR THE PERIOD ENDED OCTOBER 31, 2020

	Current Month		Year to Date		Budget	% of Budget	
REVENUES							
Assessment levy: on-roll	\$	-	\$	-	338,836	0%	
Interest		2		2	-	N/A	
Total revenues		2		2	338,836	0%	
EXPENDITURES Principal Interest		-		-	90,000 245,506	0% 0%	
Total expenditures		<u> </u>		<u> </u>	335,506	0%	
Excess/(deficiency) of revenues over/(under) expenditures		2		2	3,330	070	
Fund balance - beginning Fund balance - ending	395,25 \$395,25		395,2 \$395,2		394,269 \$397,599		

# EAST BONITA BEACH ROAD COMMUNITY DEVELOPMENT DISTRICT STATEMENT OF REVENUES, EXPENDITURES, AND CHANGES IN FUND BALANCES CAPITAL PROJECTS FUND: SERIES 2018 FOR THE PERIOD ENDED OCTOBER 31, 2020

	Current Month	Year to Date
REVENUES Total revenues	\$ - -	\$ - -
EXPENDITURES  Total expenditures	\$ <u>-</u>	\$ <u>-</u>
Excess/(deficiency) of revenues over/(under) expenditures	-	-
Fund balance - beginning Fund balance - ending	2,903 \$ 2,903	2,903 \$ 2,903

#### **DRAFT**

1 2 3 4	MINUTES OF MEETING EAST BONITA BEACH ROAD COMMUNITY DEVELOPMENT DISTRICT						
5	The Board of Supervisors of	the East Bonita Beach Road Community Development					
6	District held multiple Public Hearings and a Special Public Meeting on November 6, 2020, at						
7	10:00 a.m., at the offices of D.R. Horton, 10541 Ben C. Pratt Six Mile Cypress Parkway, Fort						
8	Myers, Florida 33966.	Myers, Florida 33966.					
9 10	Present were:						
11 12 13 14	J. Wayne Everett Ashley Koza Landon Thomas	Chair Assistant Secretary Assistant Secretary					
15 16	Also present were:						
17 18 19 20	Chuck Adams Jennifer Kilinski	District Manager District Counsel					
21 22	FIRST ORDER OF BUSINESS	Call to Order/Roll Call					
23		ng to order at 10:02 a.m. Supervisors Everett, Koza and					
24 25	Thomas were present. Supervisors Bo	ne and Martin were not present.					
26 27	SECOND ORDER OF BUSINESS	Public Comments					
28 29	There being no public commer	nts, the next item followed.					
30 31 32 33 34	THIRD ORDER OF BUSINESS	Public Hearing to Consider the Adoption of an Assessment Roll and the Imposition of Special Assessments Relating to the Financing and Securing of Certain Public Improvements					
36	A. Presentation/Consideration o	f Amended and Restated Engineer's Report [Assessment					
37	Area 2 Project] (for information	onal purposes)					

- The Engineer's Report was unchanged from when it was last presented on September 39 30, 2020.
- 40 B. Presentation/Consideration of Second Supplemental Special Assessment Methodology
   41 Report [Assessment Area 2 Project] for informational purposes)
- The Second Supplemental Special Assessment Methodology Report was unchanged from when it was last presented on September 30, 2020.
- 44 C. Affidavit/Proof of Publication
- The affidavit of publication was included for informational purposes.
- 46 **D.** Mailed Notice to Property Owner(s)
- 47 A copy of the Mailed Notice was included for informational purposes.
- E. Consideration of Resolution 2021-01, Making Certain Findings; Authorizing an 48 Improvement Plan For Assessment Area Two; Updating the Master Improvement Plan; 49 Providing an Estimated Cost of Improvements; Adopting an Assessment Area 2 50 Assessment Report; Equalizing, Approving, Confirming and Levying Debt Assessments 51 52 on Assessment Area Two; Addressing the Finalization of Special Assessments; Addressing the Payment of Debt Assessments and the Method of Collection; Providing 53 54 for the Allocation of Debt Assessments and True-Up Payments; Addressing Government Property and Transfers of Property To Units of Local, State and Federal 55 56 Government; Authorizing an Assessment Notice; and Providing for Severability,
- 57 **Conflicts and an Effective Date**
- 58 Ms. Kilinski noted the following:

64

65

66

- When levying the master lien, the Board is setting the maximum assessment levels based on the maximum benefit on the property, subject to the master lien.
- In the Engineer's Report, Mr. Underhill previously set forth the cost estimate as supplemental and outlined that those costs are both reasonable and proper and confirmed that the District may carry out the plan set forth in the Report.
  - Mr. Adams confirmed that the lands subject to the assessment are receiving benefit and that the special assessment is reasonably apportioned on the land.

68	Mr. Adams opened the Public Hearing
----	-------------------------------------

No members of the public spoke.

#### Mr. Adams closed the Public Hearing.

Mr. Adams presented Resolution 2021-01 and read the title.

On MOTION by Mr. Everett and seconded by Mr. Thomas, with all in favor, Resolution 2021-01, Making Certain Findings; Authorizing an Improvement Plan For Assessment Area Two; Updating the Master Improvement Plan; Providing an Estimated Cost of Improvements; Adopting an Assessment Area 2 Assessment Report; Equalizing, Approving, Confirming and Levying Debt Assessments on Assessment Area Two; Addressing the Finalization of Special Assessments; Addressing the Payment of Debt Assessments and the Method of Collection; Providing for the Allocation of Debt Assessments and True-Up Payments; Addressing Government Property and Transfers of Property To Units of Local, State and Federal Government; Authorizing an Assessment Notice; and Providing for Severability, Conflicts and an Effective Date, was adopted.

#### FOURTH ORDER OF BUSINESS

Acceptance of Unaudited Financial Statements as of September 30, 2020

Mr. Adams presented the Unaudited Financial Statements as of September 30, 2020. Mr. Everett asked for an update on the streetlights. Mr. Adams stated the agreement with Florida Power & Light (FPL), which is a four-party agreement, would be considered at an upcoming Beach Road Golf Estates CDD meeting, as it is the lead CDD. A \$55,000 check would be submitted on behalf of the CDD and FPL could commence the process sometime thereafter. The financials were accepted.

#### FIFTH ORDER OF BUSINESS

#### **Approval of Minutes**

#### A. September 21, 2020 Special Public Meeting

Mr. Adams presented the September 21, 2020 Special Public Meeting Minutes.

102 103 104		-	seconded by Mr. Thomas, with all in favor, the Public Meeting Minutes, as presented, were
105			
106 107	В.	September 28, 2020 Continued	Special Public Meeting
108	Б.	•	eptember 28, 2020 Continued Special Public Meeting
109	Minu	·	ptember 20, 2020 continued Special Fubile Meeting
110	IVIIII	tcs.	
<ul><li>111</li><li>112</li><li>113</li></ul>		-	d seconded by Mr. Everett, with all in favor, the discount of Special Public Meeting Minutes, as presented,
114			
115 116	C	Sontombor 20, 2020 Continued	Special Bublic Meeting
	C.	September 30, 2020 Continued	•
117		Mr. Adams presented the Se	eptember 30, 2020 Continued Special Public Meeting
118	Minu	tes.	
119			
120 121		-	nd seconded by Ms. Koza, with all in favor, the dispectation of Special Public Meeting Minutes, as presented,
122		were approved.	a special rubiic Meeting Minutes, as presented,
123			
124			
125 126	SIXTI	I ORDER OF BUSINESS	Other Business
127		There being no other business,	the next item followed.
128			
129 130	SEVE	NTH ORDER OF BUSINESS	Staff Reports
131	A.	District Counsel: Hopping, Gree	en & Sams, PA
132		There being no report, the next	item followed.
133	В.	District Engineer: Banks Engine	ering, Inc.
134		There being no report, the next	item followed.
135	C.	District Manager: Wrathell, Hu	nt and Associates, LLC
136		UPCOMING MEETINGS	

[SIGNATURES APPEAR ON THE FOLLOWING PAGE]

**DRAFT** 

November 6, 2020

EAST BONITA BEACH ROAD CDD

164	 	
163		
162		
161		
160		
159		
158		

DRAFT

EAST BONITA BEACH ROAD CDD

November 6, 2020

#### **DRAFT**

1 2 3 4			MINUTES OF I EAST BONITA BE COMMUNITY DEVELO	ACH ROAD
5	A Landowners' Meeting of the East Bonita Beach Road Community Development District			
6	was he	eld on Tuesda	ay, November 9, 2020 at 10:30	a.m., at the offices of D.R. Horton, 10541 Ben
7	C. Prat	t Six Mile Cy	press Parkway, Fort Myers, Flori	da 33966.
8				
9		Present at t	the meeting was:	
10 11 12 13		Chuck Adan J. Wayne Ev		District Manager Proxy Holder
14	FIRST	ORDER OF BI	USINESS	Call to Order/Roll Call
15 16		Mr. Adams	called the meeting to order a	t 10:35 a.m. He and Mr. J. Wayne Everett,
17	Proxy	Holder, were	present, in person.	
18				
19 20 21	SECON	ID ORDER OF	F BUSINESS t of publication was provided fo	Affidavit/Proof of Publication r informational purposes.
22				The property of the property o
23 24 25	THIRD	ORDER OF B	BUSINESS	Election of Chair to Conduct Landowners' Meeting
26		Mr. Everett	agreed to Mr. Adams serving as	Chair to conduct the Landowners' Meeting.
27				
28 29	FOUR1	TH ORDER OF	F BUSINESS	Election of Supervisors [Seats 1, 2 & 4]
30	A.	Nomination	ns	
31		Mr. Everett	nominated the following:	
32		Seat 1	Michael Bone	
33		Seat 2	J. Wayne Everett	
34		Seat 4	Tim Martin	
35		No other no	ominations were made.	

36	В.	Casting o	f Ballots			
37		I. De	etermine Number of Vot	ing Units Repres	ented	
38		A total of	67 voting units were rep	resented.		
39		II. De	etermine Number of Vot	ing Units Assign	ed by Proxy	
40		A total of	67 voting units were ass	igned, by proxy t	o Mr. Everett, by D.R. Horton	, Inc
41		Mr. Evere	ett cast the following vote	es:		
42		Seat 1	Michael Bone	67 Votes		
43		Seat 2	J. Wayne Everett	67 Votes		
44		Seat 4	Tim Martin	66 Votes		
45		III. Ba	allot Tabulation and Resu	ults		
46		Mr. Adam	ns reported the following	ballot tabulation	n, results and term lengths:	
47		Seat 1	Michael Bone	67 Votes	4-year Term	
48		Seat 2	J. Wayne Everett	67 Votes	4-year Term	
49		Seat 4	Tim Martin	66 Votes	2-year Term	
50						
51	FIFT	H ORDER OF	BUSINESS	Lando	wners' Questions/Comment	S
52 53		There bei	ng no Landowners' ques	tions or commer	its, the next item followed.	
54			0 1 1 1 1 1 1 1 1			
55	SIXTI	H ORDER OF	BUSINESS	Adiou	rnment	
56				•		
57		There bei	ng no further business to	discuss, the me	eting adjourned at 10:37 a.m	•
58 59						
60			•			
61			[SIGNATURES APP	PEAR ON THE FOLL	OWING PAGE]	
62						

	EAST BONITA BEACH ROAD CDD	DRAFT	November 9, 2020
63			
64			
65			
66			
67			
68			
69	Secretary/Assistant Secretary	Cha	ir/Vice Chair

#### **BOARD OF SUPERVISORS FISCAL YEAR 2020/2021 MEETING SCHEDULE**

#### LOCATION

office of D.R. Horton, 10541 Ben C. Pratt Six Mile Cypress Parkway, Fort Myers, Florida 33966

DATE	POTENTIAL DISCUSSION/FOCUS	TIME	
November 6, 2020	Public Hearings and Special Meeting  Ember 9, 2020  Landowners' Meeting  Ember 14, 2020  Special Meeting  Tay 17, 2021  Regular Meeting	10:00 AM	
November 9 2020	Landowners' Meeting	10:30 AM	
110701111111111111111111111111111111111	Landowners Weeting	10.30 AIVI	
December 14, 2020	Special Meeting	11:00 AM	
May 17, 2021	Regular Meeting	10:30 AM	
August 16, 2021	Public Hearing & Regular Meeting	10:30 AM	